

### **UMWELT CONSULTING LIMITED**

23/F, On Hong Commercial Building, 145 Hennessy Road, Wan Chai, Hong Kong

By Post

Our Ref : P221002-BMR-R7-VR

Date

: 11th July 2023

Binnies Hong Kong Limited 43/F, AIA Kowloon Tower, 100 How Ming Street, Kwun Tong, Kowloon, Hong Kong

Attn: Wilson CK Lam

#### Agreement No. DHSR/IEC/001

Consultancy Service of Independent Environmental Checker (IEC) for Relocation of Diamond Hill Fresh Water and Salt

Water Service Reservoirs to Caverns under Contract No. 21/WSD/21

**Baseline Monitoring Report** 

Dear Sir,

Pursuant to Condition 3.3 of Environmental Permit (EP) No. EP-602/2021, please note the Baseline Monitoring Report Revision 7.0, dated 10 July 2023 submitted under the EP, certified by the Environmental Team Leader on 10 July 2023, had been reviewed and is hereby verified.

Should you have any query, please feel free to contact the undersigned at 3756 9590 or <a href="mailto:ivanting@umwelt.consulting">ivanting@umwelt.consulting</a> .

Your faithfully,

For and on behalf of:

**Umwelt Consulting Limited** 

Ting Po Chung Ivan

Independent Environmental Checker





## Contract No. 21/WSD/21

Relocation of Diamond Hill Fresh Water and Salt Water Service Reservoirs to Caverns

Base	lina	1/1	onite	rina	$\mathbf{p}_{\alpha}$	nort
Dase	IIIIE	TAT	.OIIIU	ишg	VG	րու ւ

Prepared for:

**Water Supplies Department** 

Prepared by:

**Acuity Sustainability Consulting Limited** 

Date: 10 July 2023

Project No.: ASCL-230168321

Reference No.: BMR-7.0

Certified by:

F. C. Tsang

**Environmental Team Leader** 

Tour Fauldery





## Content

EXE	ECUTIVE SUMMARY	1
1.	INTRODUCTION	3
1.1	Project Background	3
1.2	Purpose of Baseline Monitoring Report	4
2.	AIR QUALITY MONITORING	5
2.1	Monitoring Requirements	5
2.2	Monitoring Locations	5
2.3	Air Quality Monitoring Parameter, Frequency and Duration	6
2.4	Monitoring Equipment and Methodology and QA/ QC Procedure	6
2.5	Results and Observation	7
2.6	Action and Limit Levels	8
3.	NOISE MONITORING	9
3.1	Monitoring Requirements	9
3.2	Monitoring Locations	9
3.3	Noise Monitoring Parameter, Frequency and Duration	10
3.4	Monitoring Equipment, Methodology and QA / QC Procedure	10
3.5	Maintenance and Calibration	12
3.6	Results and Observations	12
3.7	Action and Limit Levels	13
4.	CONCULSION	14
4.1	Revision for inclusion in the EM&A Manual	14
4.2	Air Quality	15
4.3	Noise	15





## **List of Tables**

Table A1	Summary of Baseline 1-hour TSP Monitoring Results
Table A2	Calculated Action and Limit Levels for 1-hour TSP
Table A3	Summary of Daytime Baseline Noise Monitoring Results
Table A4	Action and Limit Levels for Construction Noise Monitoring
Table 2.1	Designated Air Quality Monitoring Locations proposed in the approved EM&A Manual
Table 2.2	Updated Baseline Air Quality Monitoring Station
Table 2.3	Baseline Monitoring Parameter, Frequency and Duration
Table 2.4	Baseline Air Quality Monitoring Equipment
Table 2.5	Baseline Air Quality Monitoring Period
Table 2.6	Summary of Baseline 1-hour TSP Monitoring Results
Table 2.7	Influencing Factors at / near Air Quality Monitoring Stations
Table 2.8	Action and Limit Levels for Air Quality during Construction Period
Table 2.9	Calculated Action and Limit Levels for 1-hour TSP
Table 3.1	Designated Noise Monitoring Station proposed in the Approved EM&A Manual
Table 3.2	Updated Baseline Noise Monitoring Station
Table 3.3	Baseline Monitoring Parameter, Frequency and Duration
Table 3.4	Type of Noise Measurement
Table 3.5	Baseline Noise Monitoring Equipment
Table 3.6	Baseline Noise Monitoring Period
Table 3.7	Summary of Daytime Baseline Noise Monitoring Results
Table 3.8	Influencing Factors at Noise Monitoring Stations
Table 3.9	Action and Limit Levels for Construction Noise Monitoring
Table 4.1	Summary of Revisions for Inclusion in the EM&A Manual
List of Figure	
Figure 2.1	Proposed Air Quality Monitoring Stations

8	F
Figure 2.2	Updated Air Quality Monitoring Stations
Figure 3.1	Proposed Noise Monitoring Stations
Figure 3.2	<b>Updated Noise Monitoring Stations</b>

## **List of Appendices**

Appendix A	Air Quality and Noise Monitoring Equipment Calibration Certificates
Appendix B	Baseline Monitoring Schedule
Appendix C	Baseline 1-hour TSP Monitoring Results and Graphical Presentation
Appendix D	Baseline Noise Monitoring Results and Graphical Presentation
Appendix E	Extract of Meteorological Observations for Hong Kong





## **EXECUTIVE SUMMARY**

In accordance with the approved Environmental Monitoring and Audit (EM&A) Manual for the Project (AEIAR-232/2021), baseline monitoring for air quality and noise should be conducted prior to the commencement of major construction works. Pursuant to Environmental Permit (EP-602/2021) Condition 3.3, Baseline Monitoring Report shall be submitted to the Director of Environmental Protection at least 2 weeks before the commencement of construction of the Project.

The baseline monitoring for 1-hour Total Suspended Particulate (TSP) monitoring was carried out between 27 February and 12 March 2023 and between 2 May and 16 May 2023. Baseline 1-hour TSP monitoring was conducted at least three times per day at each monitoring station during the daytime. Data collected were reviewed and analysed to establish the background air quality at five monitoring stations. **Table A1** summarizes the results of the baseline 1-hour TSP monitoring.

**Table A1** Summary of Baseline 1-hour TSP Monitoring Results

Stations	Average (μg/m³)	Range (µg/m³)	Sampling Parameter
DM-1	77	68 - 88	
DM-2	60	49 - 69	
DM-3	61	53 - 69	1-hour TSP
DM-4	69	49 - 85	
DM-4a	64	55 - 73	

The baseline 1-hour TSP monitoring results form the basis for determining the air quality criteria for the impact monitoring. Table A2 presents the Action and Limit Levels for impact monitoring of 1-hour TSP.

Table A2 Calculated Action and Limit Levels for 1-hour TSP

Stations Action Level (µg/m³)		Limit Level (µg/m³)
DM-1	300.1	
DM-2	289.0	
DM-3	289.7	500
DM-4	294.9	
DM-4a	291.6	

The baseline noise monitoring was carried out at three noise monitoring stations (NM-2, NM-3, NM-4a) between 27 February and 12 March 2023 according to the approved EM&A Manual. The baseline noise monitoring was carried out at the other three noise monitoring stations (NM-4, NM-5, NM-6) between 2 May and 16 May 2023. Data collected were reviewed and analysed to establish the background noise at these three monitoring stations. **Table A3** summarizes the results of the baseline noise monitoring.





**Table A3** Summary of Daytime Baseline Noise Monitoring Results

	Noise Level, dB(A)			
Monitoring Station	$L_{eq}$ (30-min)			
	Mean	Minimum	Maximum	
NM-2	70.6	68.8	72.8	
NM-3	65.2	63.6	66.8	
NM-4	64.6	60.6	65.5	
NM-4a	72.6	71.3	73.7	
NM-5	65.3	63.9	67.6	
NM-6	72.6	71.4	74.4	

The Action and Limit Levels for construction noise monitoring are presented in Table A4.

Table A4 Action and Limit Levels for Construction Noise Monitoring

Monitoring Stations	Action Level	Limit Level	Time Period
NM-2		75 dB(A)	
NM-3	When one documented	70/ 65 dB(A) *	0700 - 1900 hours on
NM-4	complaint is received	75 dB(A)	normal weekdays
NM-4a		75 dB(A)	

Note:

<sup>\*</sup> Reduce to 70 dB(A) for schools and 65 dB(A) during school examination periods.



## 1. INTRODUCTION

## 1.1 Project Background

- 1.1.1 The relocated Diamond Hill Fresh Water and Salt Water Service Reservoirs (DHSRs) will be constructed in a series of caverns linked by access tunnels and adits. The relocated Diamond Hill Fresh Water Service Reservoirs (DHFWSR) and Diamond Hill Salt Water Service Reservoirs (DHSWSR) will be compartmented while the existing Diamond Hill Pumping Station (DHPS) will be split into two (2) pump houses for fresh and salt water supply when relocated.
- 1.1.2 Ancillary facilities to be constructed near the tunnel portal may include transformer room, switch room, emergency generator room, control room, ventilation building, and pumping station control room, which will be constructed in an above-ground building outside the tunnel.
- 1.1.3 The scope of the Project comprises the following:
  - a) Construction of the relocated DHSRs and associated pumping stations and water main laying works;
  - b) Construction of tunnels, adits, ventilation system and caverns for accommodating the relocated DHSRs and the associated facilities;
  - c) Terminating the operation of the existing DHSRs and the associated facilities; and
  - d) All other associated works that are incidental to and necessary for the completion of the Project.
- 1.1.4 The major construction activities of the Project include earthworks, drilling and blasting, construction of concrete structures, handling and transportation of excavated materials, water mains laying, installation of electrical and mechanical (E&M) equipment and material transportation. The operation of the existing DHSRs and the associated facilities will be terminated after the completion of the testing and commissioning of the relocated DHSRs. Under the Project, the existing DHSRs and associated facilities will be retained after termination of the operation. The subsequent demolition works will be carried out by other government departments/ project proponents.
- 1.1.5 The Project is a Designated Project under Item Q.2, Part I of Schedule 2 of the Environmental Impact Assessment Ordinance, "Underground Rock Caverns", which requires an environmental permit from the Environmental Protection Department for its construction and operation.
- 1.1.6 Pursuant to the Environmental Impact Assessment Ordinance (EIAO), the Director of Environmental Protection Department (EPD) granted the Environmental Permits (EP-602/2021) to the Water Supplies Department (WSD) for the Project.
- 1.1.7 Acuity Sustainability Consulting Limited (ASCL) is commissioned by Chun Wo Sinohydro Joint Venture to undertake the role of Environmental Team (ET) under





the Environmental Permit (EP) EP-602/2021, and to carry out the EM&A programme in fulfilment of the EM&A Manual, and other requirements stipulated in the associated EIA Report.

## 1.2 Purpose of Baseline Monitoring Report

1.2.1 The Baseline Monitoring Report is prepared in accordance with condition 3.2 of Environmental Permit No. EP-602/2021 and to fulfil the requirements of EM&A Manual for the Project. This Report presents the baseline monitoring requirement, methodologies, monitoring locations, parameter, criteria of air quality and noise monitoring and the baseline monitoring results collected at the air quality monitoring stations DM-1, DM-2, DM3, DM4 and DM-4a (**Table 2.2**), and noise monitoring stations NM-2, NM-3, NM-4, NM-4a, NM5 and NM6 (**Table 3.2**). Noise monitoring was not conducted at NM-1 due to access not granted by the management office of the premises.





## 2. AIR QUALITY MONITORING

## 2.1 Monitoring Requirements

- 2.1.1 In accordance with the EM&A Manual, baseline air quality monitoring shall be carried out at all of the designated monitoring locations for at least 14 consecutive days prior to the commissioning of major construction works to obtain 1-hour Total Suspended Particulates (TSP) samples. The selected baseline monitoring stations should reflect baseline conditions at the impact stations. One-hour sampling should be done at least 3 times per day while the highest dust impact is expected.
- 2.1.2 During the baseline monitoring, there should not be any major construction or dust generation activities in the vicinity of the monitoring stations.

### 2.2 Monitoring Locations

2.2.1 The proposed air quality monitoring locations during the baseline air quality monitoring are listed in **Table 2.1** and shown in **Figure 2.1**.

Table 2.1 Designated Air Quality Monitoring Locations proposed in the approved EM&A Manual

ID	ASR ID	Description
DM-1	ASR 2	Tennis Court near Tin Ma Court
DM-2	ASR 5	Chun Sing House, Tin Ma Court
DM-3	ASR 7	Grace Methodist Church Kindergarten
DM-4	ASR 9	Block 6, Tsui Chuk Garden

- 2.2.2 The Environmental Team (ET) had issued letters to the property management offices (MO) of the concerned premises to seek approval for setting up monitoring stations at the designated locations. While permissions of access have been obtained for ASR2, ASR5 and ASR7, no response was received from the MO of Tsui Chuk Garden before the deadline. To avoid delay in monitoring programme, air quality monitoring station DM-4 was proposed to relocate to Wang King House, Tin Wang Court (**Figure 2.2**) about 130 m south-east from DM-4. The alternative monitoring location (DM-4a) meets the following criteria of alternative monitoring location as stated in Section 4.6.3 of the EM&A Manual:
  - i. At the site boundary or such locations close to the major dust emission source;
  - ii. Close to the (planned) air sensitive receivers as defined in the EIAO-TM;
  - iii. Proper position/ sitting and orientation of the monitoring equipment; and
  - iv. Take into account the prevailing meteorological conditions.
- 2.2.3 Permission of access was later obtained from the Incorporated Owners of Tsui Chuk Garden in late February 2023, and the ET was advised to resume the baseline air quality monitoring at Block 6, Tsui Chuk Garden (DM-4), which was agreed by the EPD, the Engineer (ER) and the Independent Environmental Checker (IEC).





2.2.4 The updated air quality monitoring locations for baseline monitoring are listed in **Table 2.2** and presented in **Figure 2.2**.

**Table 2.2 Updated Baseline Air Quality Monitoring Stations** 

ID	ASR ID	Description	
DM-1	ASR 2	Tennis Court near Tin Ma Court	
DM-2	ASR 5	Chun Sing House, Tin Ma Court	
DM-3	ASR 7	Grace Methodist Church Kindergarten	
DM-4	ASR 9	Block 6, Tsui Chuk Garden	
DM-4a	ASR 8	Road pavement near Wang King House, Tin Wang Court	

## 2.3 Air Quality Monitoring Parameter, Frequency and Duration

2.3.1 **Table 2.3** summarized the monitoring parameter, duration and frequency of baseline air quality monitoring.

 Table 2.3
 Baseline Monitoring Parameter, Frequency and Duration

Parameter	Frequency	Duration	
1-hour TSP	3 times per day	Consecutive days of at least 2 weeks	

## 2.4 Monitoring Equipment and Methodology and QA/QC Procedure

Proposal of Using Portable Direct Reading Dust Meter

- 2.4.1 Direct reading dust meter were used for measuring 1-hour TSP levels during the baseline air quality monitoring. According to Section 4.4.1 of the EM&A Manual, the proposed use of direct reading dust meter was submitted to and agreed by the IEC.
- 2.4.2 Direct reading dust meters have been calibrated against high volume samplers (HVSs) annually. A 2-day, three 3-hour measurement results per day from direct reading dust meters were taken to compare the sampling results from the HVS. The correlation between the direct reading dust meters and the HVSs were then concluded. By accounting for the correlation factor, the direct reading dust meter is considered to achieve comparable results as those of the HVS.
- 2.4.3 The 1-hour TSP measurement follows the instruction provided in the manufacturer's manual. Before initiating a measurement, zeroing the portable dust meter was carried out to ensure the accuracy of each measurement.
- 2.4.4 Sufficient number of monitoring instruments were prepared by the ET for carrying out the baseline monitoring. All equipment and associated instrumentation were clearly labelled.





- 2.4.5 Equipment used in the baseline air quality monitoring programme is summarised in **Table 2.4.** Calibration certificates for the baseline air quality monitoring equipment are attached in **Appendix A**.
- 2.4.6 Wind data were collected from the records of Hong Kong Observatory Kai Tak Wind Station (22.30966N, 114.21336E), which is located at the south-eastern side of runway of the former Kai Tak Airport about 4.5 km south-east from the project site.

Table 2.4 Baseline Air Quality Monitoring Equipment

Equipment	Brand and Model	Serial No.	Calibration Due Date
	Sibata LD-5R	851820	15 October 2023
Direct Reading		882109	15 October 2023
Dust Meter		JC-220710221	15 October 2023
	PC-3A(E)	JC-2110283	15 October 2023

### 2.5 Results and Observation

2.5.1 The baseline air quality monitoring period for different monitoring stations are summarised in **Table 2.5** and the baseline monitoring schedules are presented in **Appendix B**.

**Table 2.5** Baseline Air Quality Monitoring Period

Stations	Date
DM-1, DM-2, DM-3 and DM-4a	From 27 February to 12 March 2023
DM-4	From 2 May to 16 May 2023

Remark: Due to the inclement weather on 14 May 2023, baseline air quality monitoring at DM-4 was cancelled.

2.5.2 The baseline air quality monitoring results are summarized in **Table 2.6**. Details of air quality results are presented in **Appendix C**.

Table 2.6 Summary of Baseline 1-hour TSP Monitoring Results

Monitoring	TSP Concentration, μg/m <sup>3</sup>		
Stations	Average	Minimum	Maximum
DM-1	77	68	88
DM-2	60	49	69
DM-3	61	53	69
DM-4	69	49	85
DM-4a	64	55	73





2.5.3 During the baseline monitoring, no construction activity of the Project was conducted in the vicinity of the monitoring locations and in the Project site.

Table 2.7 Influencing Factors at / near Air Quality Monitoring Stations

<b>Monitoring Stations</b>	Influencing Factors
DM-1	Road Traffic
DM-2	Road Traffic
DM-3	Road Traffic
DM-4	Not identified
DM-4a	Road Traffic

2.5.4 Extracts of wind data recorded at Kai Tak Wind Station available from the Hong Kong Observatory are presented in **Appendix E**.

### 2.6 Action and Limit Levels

2.6.1 The baseline 1-hour TSP monitoring results form the basis of determining the air quality criteria for the impact monitoring. **Table 2.8** shows the criteria for establishing the action and limit levels for air quality monitoring.

Table 2.8 Action and Limit Levels for Air Quality during Construction Period

Parameter	Action Level	Limit Level
1-hour TSP	For baseline level $384 \mu g/m^3$ , action level = (baseline level $\times$ 1.3 + limit level) $\div$ 2	500
level in µg/m³	For baseline level $> 384 \mu g/m^3$ , action level = limit level.	μg/m <sup>3</sup>

2.6.2 Following the above guidelines, the action and limit levels for 1-hour TSP impact monitoring have been set and presented in **Table 2.9**.

Table 2.9 Calculated Action and Limit Levels for 1-hour TSP

Monitoring Stations	Action Level (μg/m³)	Limit Level (µg/m³)
DM-1	300.1	
DM-2	289.0	
DM-3	289.7	500
DM-4	294.9	
DM-4a	291.6	





## 3. NOISE MONITORING

## 3.1 Monitoring Requirements

3.1.1 Baseline noise monitoring shall be carried out daily in all of the identified monitoring stations for at least 2 weeks prior to the commissioning of the construction works. During the baseline monitoring, there shall not be any construction activities in the vicinity of the monitoring stations. Any non-project related construction activities in the vicinity of the monitoring stations during the baseline monitoring should be noted and the source(s) and location(s) of such activities should be properly recorded.

## 3.2 Monitoring Locations

3.2.1 The proposed noise monitoring location during the baseline noise monitoring are listed in **Table 3.1** and shown in **Figure 3.1**.

Table 3.1 Designated Noise Monitoring Station proposed in the Approved EM&A Manual

ID	NSR ID	Description
NM-1	NSR 2	Block 1, Meridian Hill
NM-2	NSR 3	Chun Sing House, Tin Ma Court
NM-3	NSR 5	Grace Methodist Church Kindergarten
NM-4	NSR 7	Block 6, Tsui Chuk Garden

- 3.2.2 The ET has issued letters to the MO of the concerned premises to seek approval for setting up monitoring stations at the designated locations. While permission of access were obtained for NM-2 and NM-3, no response was received from the MO of Tsui Chuk Garden before the deadline. To avoid delay in monitoring programme, alternate monitoring location NM-4a, which is a road pavement near Wang King House, Tin Wang Court (**Figure 3.2**) about 130 m south-east from NM-4, was proposed.
- 3.2.3 The MO of Meridian Hill had rejected the ET's request to set up and carry out noise monitoring at Block 1, Meridian Hill (NM-1). Noise monitoring station at NM-1 was cancelled following discussion and agreement with the EPD and the IEC.
- 3.2.4 Permission of access has been obtained from the Incorporated Owners of Tsui Chuk Garden in late February 2023. The ET was advised to resume the baseline noise monitoring at Block 6, Tsui Chuk Garden (NM-4), which was agreed by the EPD, the ER and the IEC. Additional noise monitoring stations were also proposed by the ET at Wo Tin House, Shatin Pass Estate (NM-5) and Sheung Fung Street Customs Staff Quarter (NM-6) and were agreed by the IEC, the ER and the EPD.
- 3.2.5 The noise monitoring locations for baseline monitoring are listed in **Table 3.2**.





**Table 3.2 Updated Baseline Noise Monitoring Station** 

ID	NSR ID	Description
NM-2	NSR 3	Chun Sing House, Tin Ma Court
NM-3	NSR 5	Grace Methodist Church Kindergarten
NM-4	NSR 7	Block 6, Tsui Chuk Garden
NM-4a	NSR 6	Road pavement near Wang King House, Tin Wang Court
NM-5	NSR 25	Wo Tin House, Shatin Pass Estate
NM-6	NSR P1	Sheung Fung Street Customs Staff Quarters

## 3.3 Noise Monitoring Parameter, Frequency and Duration

- 3.3.1 Baseline noise level was measured by the ET and measured in terms of the A-weighted equivalent continuous sound pressure level ( $L_{eq}$ ) over a 30-minute interval.
- 3.3.2 As supplementary information for data auditing, statistical results such as  $L_{10}$  and  $L_{90}$  were also obtained for reference.
- 3.3.3 **Table 3.3** summarized the monitoring parameters, duration, and frequency of baseline noise monitoring.

 Table 3.3
 Baseline Monitoring Parameter, Frequency and Duration

Parameters	Frequency and Duration
$L_{eq(30 ext{-min})} \ L_{10(5 ext{-min})} \ L_{90(5 ext{-min})}$	At least once per day between 07:00 and 19:00 for 14 consecutive days - $(L_{eq(30-\min)})$ as an average of six consecutive $L_{eq}$ over 5 minutes)

#### 3.4 Monitoring Equipment, Methodology and QA / QC Procedure

- 3.4.1 As referred to the technical memorandum (TM) issued under the NCO, sound level meters in compliance with the International Electrotechnical Commission Publications 651: 1979 (Type 1) and 804: 1985 (Type 1) specifications were used for carrying out the baseline noise monitoring.
- 3.4.2 Noise measurements were not made in fog, rain, wind with a steady speed exceeding 5 m/s or wind with gusts exceeding 10 m/s. The wind speed was checked with a portable wind speed meter capable of measuring the wind speed in m/s.
- 3.4.3 Sufficient numbers of noise measuring equipment and associated instrumentation were prepared by the ET. All the equipment and associated instrumentation were clearly labelled.
- 3.4.4 Wind data were collected from the records of Hong Kong Observatory Kai Tak Wind Station (22.30966N, 114.21336E), which is located at the south-eastern side



of runway of the former Kai Tak Airport about 4.5 km south-east from the project site.

- 3.4.5 The monitoring procedures are as follows:
  - For façade measurement, the monitoring station was set at a point 1 m from the exterior of the sensitive receivers building façade and set at a position 1.2 m above the ground. For free-field measurement, the monitoring station was set at a position 1.2 m above the ground.
  - The battery condition was checked to ensure good functioning of the meter.
  - Parameters such as frequency weighting, the time weighting and the interval were set as follows:
    - Frequency weighting: A
    - Time weighting : Fast
    - Interval : 30 minutes  $(L_{eq(30-\min)})$  would be determined for

daytime noise by calculating the logarithmic

average of six  $L_{eq(5-min)}$  data

- Prior to and after each noise measurement, the meter was calibrated using an acoustic calibrator for 94.0 dB at 1000 Hz. If the difference in the calibration level before and after measurement is more than 1.0 dB, the measurement was considered invalid and repeat of noise measurement will be required after recalibration or repair of the equipment.
- At the end of the monitoring period, the values of  $L_{eq}$ ,  $L_{90}$  and  $L_{10}$  were recorded. In addition, noise sources were recorded on a standard record sheet.
- 3.4.6 **Table 3.4** summarized the type of measurement undertaken in the six noise monitoring stations.

**Table 3.4** Type of Noise Measurement

Monitoring Stations	Measurement
NM-2	Façade
NM-3	Façade
NM-4	Façade
NM-4a	Free field
NM-5	Façade
NM-6	Free field

3.4.7 **Table 3.5** summarized the noise monitoring equipment used during the baseline noise monitoring. Calibration certificates for the baseline noise monitoring equipment are attached in **Appendix A**.



**Table 3.5 Baseline Noise Monitoring Equipment** 

Equipment	Model (Serial Number)	<b>Calibration Due Date</b>
Cound Lovel Motor	VI 2 (A2A 00606 E0)	25 March 2023
Sound Level Meter	XL2 (A2A-09696-E0)	3 April 2024
Sound Calibrator	NC 75 (34724243)	4 July 2023

#### 3.5 Maintenance and Calibration

- 3.5.1 Maintenance and calibration procedures are as follows:
  - The microphone head of the sound level meter and calibrator were cleaned with a soft cloth; and
  - The sound level meter and calibrator were calibrated annually by a HOKLAS laboratory or the manufacturer.

#### 3.6 Results and Observations

3.6.1 The baseline noise monitoring period for different monitoring stations are summarised in **Table 3.6** and the baseline monitoring schedules are presented in **Appendix B**.

**Table 3.6** Baseline Noise Monitoring Period

Stations	Date
NM-2, NM-3, and NM-4a	From 27 February to 12 March 2023
NM-4, NM-5, and NM-6	From 2 May to 16 May 2023

Remark: Due to the inclement weather on 14 May 2023, baseline noise monitoring at NM-4, NM5 and NM-6 were cancelled.

3.6.2 The baseline noise monitoring results are summarised in **Table 3.7**. Details of baseline noise monitoring results and graphic presentation of the data are given in **Appendix D**. Weather conditions recorded during the baseline monitoring period area shown in **Appendix E**.

**Table 3.7 Summary of Daytime Baseline Noise Monitoring Results** 

3.6	Noise Level, dB(A)					
Monitoring Station						
Station	Mean	Minimum	Maximum			
NM-2	70.6	68.8	72.8			
NM-3	65.2	63.6	66.8			
NM-4	64.6	60.6	65.5			
NM-4a	72.6	71.3	73.7			
NM-5	65.3	63.9	67.6			
NM-6	72.6	71.4	74.4			





3.6.3 During the baseline noise monitoring period, the influencing factors which may affect the results are summarized in **Table 3.8**.

**Table 3.8 Influencing Factors at Noise Monitoring Stations** 

<b>Monitoring Stations</b>	Influencing Factors
NM-2	Road Traffic, other construction noise (Breaker)
NM-3	Road Traffic
NM-4	Road Traffic (fire truck alarm)
NM-4a	Road Traffic
NM-5	Road Traffic
NM-6	Road Traffic

#### 3.7 Action and Limit Levels

3.7.1 The action and limit levels were established in accordance with the EM&A Manual. **Table 3.9** presents the Action and Limit Level for construction noise.

**Table 3.9 Action and Limit Levels for Construction Noise Monitoring** 

Monitoring Stations	Action Level	Limit Level	Time Period
NM-2		75 dB(A)	
NM-3	When one documented complaint is received	70/ 65 dB(A) *	
NM-4		75 dB(A)	0700 - 1900 hours on
NM-4a		75 dB(A)	normal weekdays
NM-5		75 dB(A)	
NM-6		75 dB(A)	

Notes: If works are to be carried out during restricted hours, the conditions stipulated in the construction noise permit issued by the Noise Control Authority have to be followed.

<sup>\*</sup> Reduce to 70 dB(A) for schools and 65 dB(A) during school examination periods.





## 4. CONCULSION

#### 4.1 Revision for inclusion in the EM&A Manual

- 4.1.1 The baseline monitoring was conducted according to the EM&A Manual for air quality and noise.
- 4.1.2 The monitoring methodology, parameters monitored, and monitoring location are all generally in line with the EM&A Manual for the Project.
- 4.1.3 Summary of revisions for inclusion in the EM&A Manual are shown in **Table 4.1**.

Table 4.1 Summary of Revisions for Inclusion in the EM&A Manual

1 abit 4.1	Summary of Kevisions for Inclusio	
Revision(s)	Details	Relevant Section(s) in this Baseline Monitoring Report
1	Due to no response was received from the MO of DM-4 - Block 6, Tsui Chuk Garden before the deadline, an alternative air quality monitoring station was proposed at road pavement near Wang King House, Tin Wang Court (DM-4a).	Section 2.2
2	Due to objection from MO of NM-1 - Block 1, Meridian Hill for setting up a noise monitoring station, noise monitoring was not conducted at the monitoring location.	Section 3.2
3	Due to no response was received from the MO of NM-4 - Block 6, Tsui Chuk Garden before the deadline, an alternative noise monitoring station was proposed at road pavement near Wang King House, Tin Wang Court (NM-4a).	Section 3.2
4	Permission of access has been obtained from the Incorporated Owners of Tsui Chuk Garden in late February 2023, air quality and noise monitoring were resumed at Block 6, Tsui Chuk Garden.	Sections 2.2 and 3.2
5	Two additional noise monitoring stations were proposed by the ET at Shatin Pass Estate and Sheung Fung Street Customs Staff Quarters, where the open trench method would be adopted in some of the watermains construction works.	Sections 2.2 and 3.2

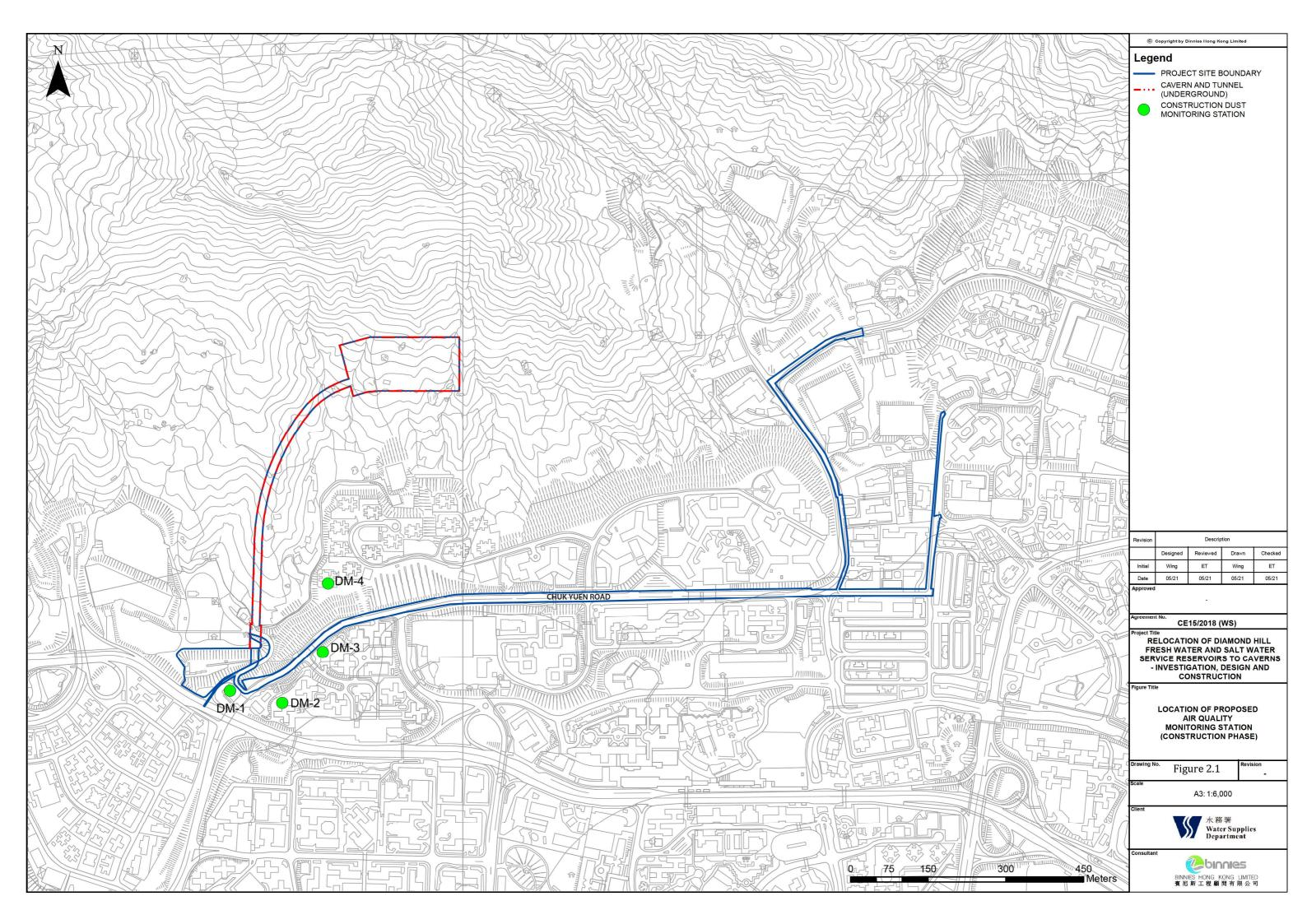


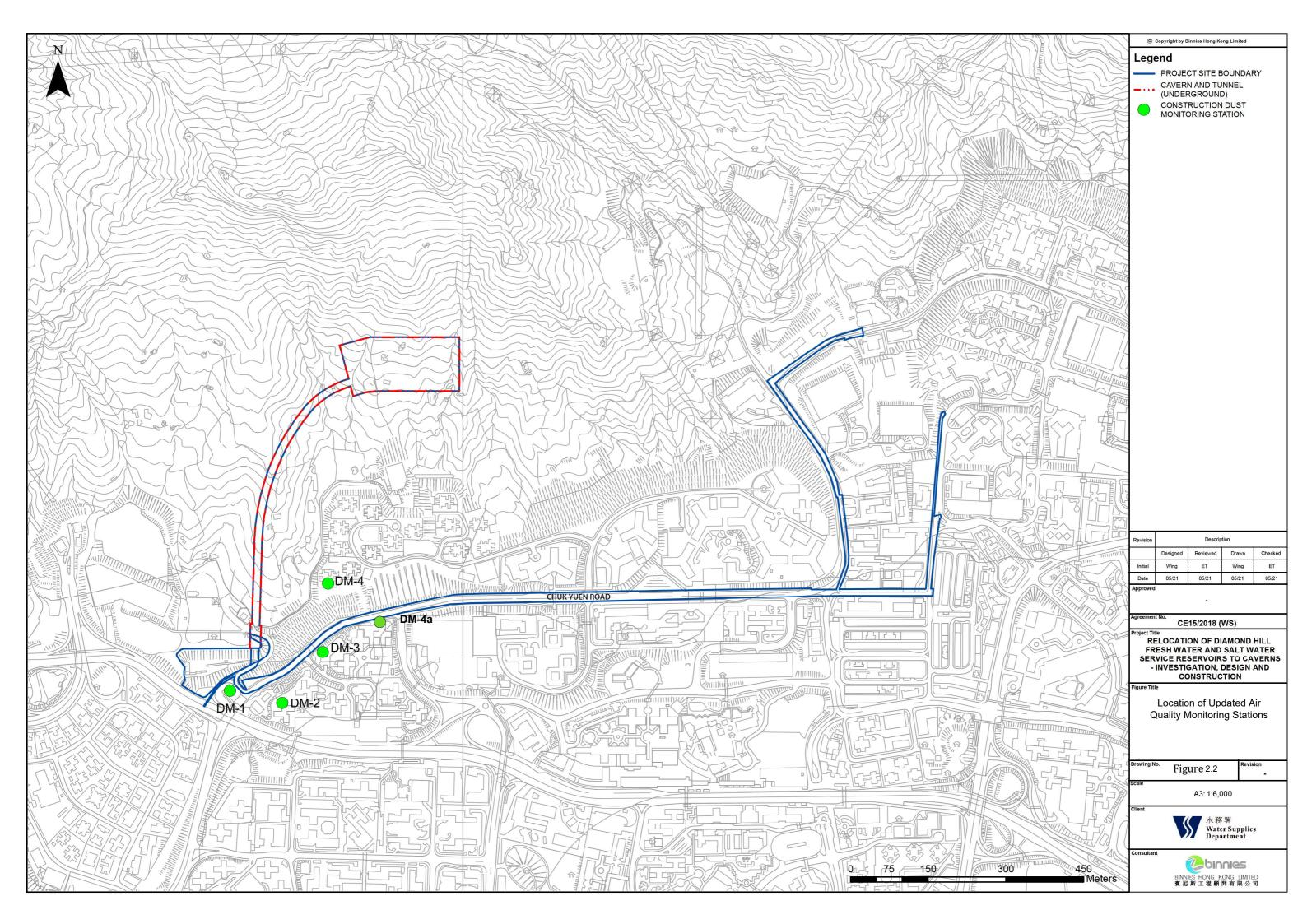
## 4.2 Air Quality

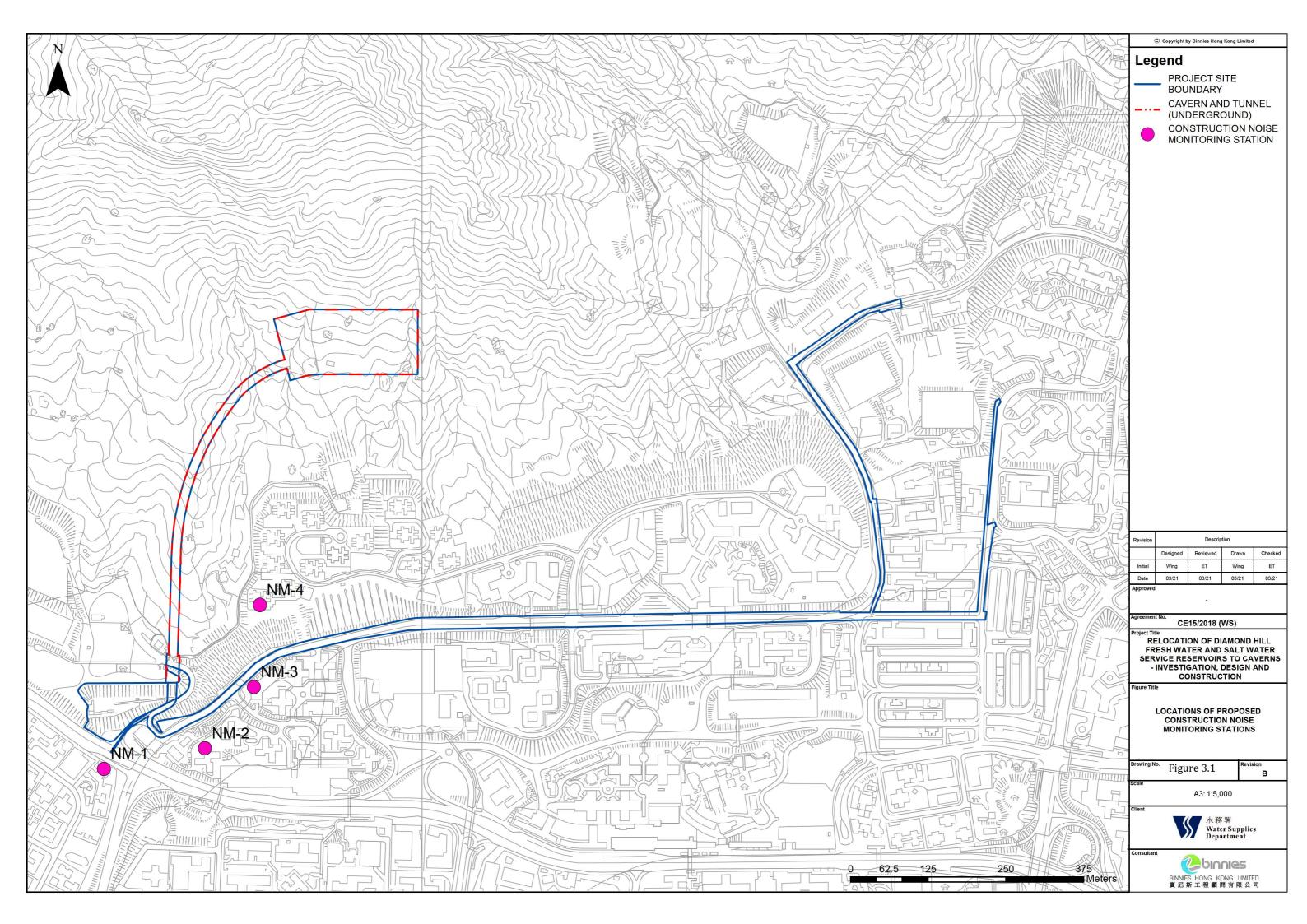
- 4.2.1 Baseline air quality monitoring at monitoring stations DM-1, DM-2, DM-3 and DM-4a were carried out between 27 February and 12 March 2023, and at monitoring station DM-4 between 2 May and 16 May 2023.
- 4.2.2 No major construction activity of the Project was conducted in the vicinity of the monitoring locations and in the Project site. Other influencing factors could be referred to **Table 2.7**.
- 4.2.3 The baseline air quality monitoring results were considered representative to the ambient air quality condition of the respective sensitive receivers.
- 4.2.4 Action and limit levels were derived based on the baseline 1-hour TSP monitoring results according to the EM&A Manual.

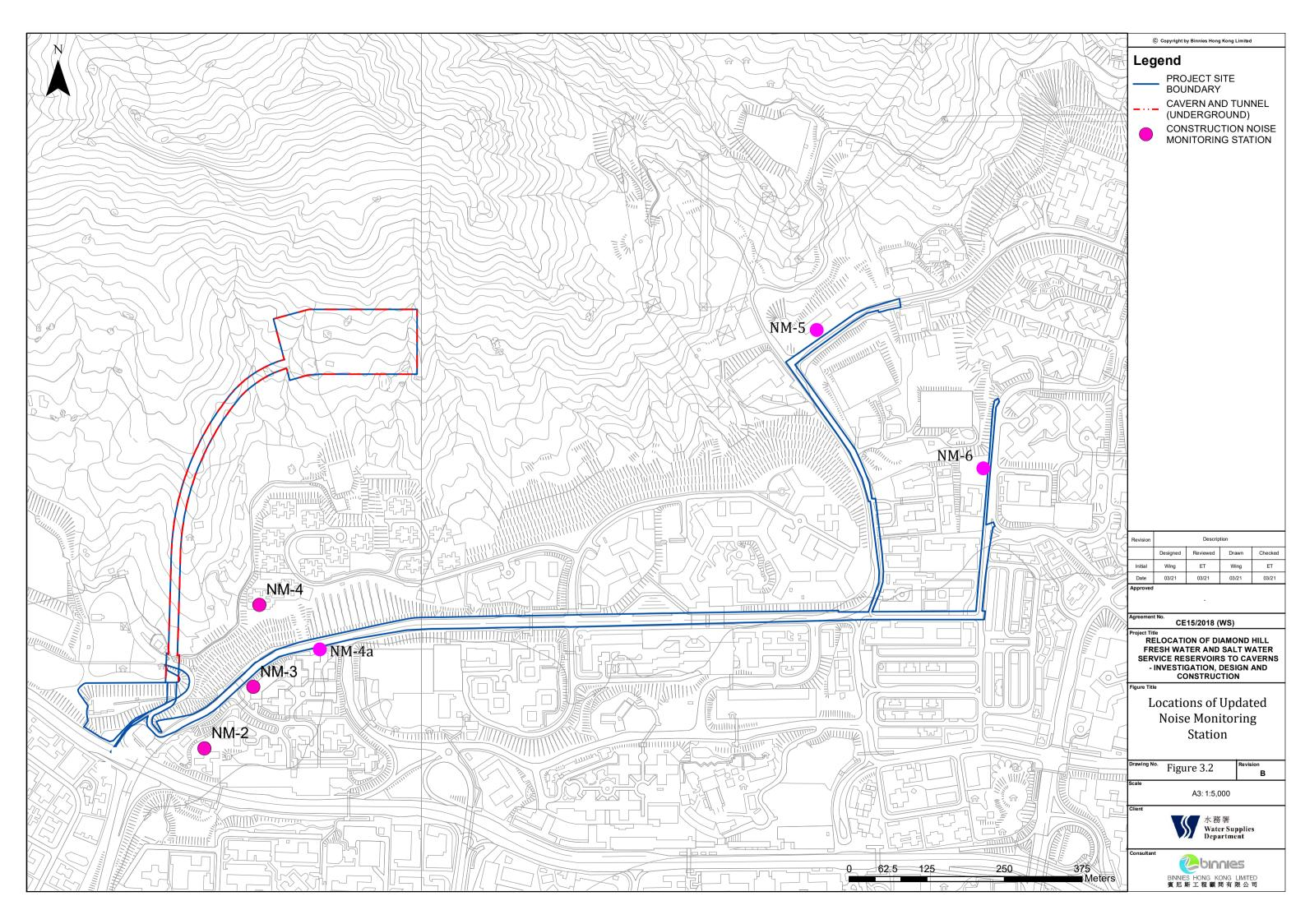
#### 4.3 Noise

- 4.3.1 Baseline noise monitoring for noise monitoring stations NM-2, NM-3 and NM-4a were carried out between 27 February and 12 March, and at monitoring stations NM-4, NM-5 and NM-6 between 2 May 2023 and 16 May 2023.
- 4.3.2 No major construction activity of the Project was conducted in the vicinity of the monitoring locations and in the project site. Other influencing factors could be referred to **Table 3.8**.
- 4.3.3 The action and limit levels to be adopted for impact noise monitoring are presented in **Table 3.9**.
- 4.3.4 The baseline noise monitoring results are considered representative to the ambient noise level at all monitoring stations.













## Appendix A

**Air Quality and Noise Monitoring Equipment Calibration Certificates** 









Unit C, 11/F, Ford Glory Plaza, Nos. 37–39 Wing Hong Street, Cheung Sha Wan, Kowloon.



Verification Curve

= 1.1948x - 4.2432

 $R^2 = 0.9616$ 

Tel. : (852) 2698 6833 Fax.: (852) 2698 9383

## Sibata LD-5R K-Factor Verification Test by Total Suspended Particulates HVS Test Report

16-Oct-22

Verification Test Date: 9-Oct-22

15-Oct-23 Next Verification Test Date: Unit-under-Test- Model No. Sibata LD-5R Unit-under-Test Serial No. 851820

Our Report Refrence No. RPT-22-HVS-0019

Standard Equipment Information								
Verification Equipment Type	Tisch TSP	Tisch HVS						
vermeation Equipment Type	HVS	Calibrator						
Standard Equipment Model No.	TE-5170X	TE-5025A						
Equipment serial no.	MFC 1049	3465						
Last Calibration Date	28-Sep-22	28-Jun-22						
Next Calibration Date	28-Nov-22	29-Jun-23						

Verification	Date	Time		K-Factor	Counts/ Minute (R)	Total Counts	TSP Sample	Dust Concentration (ug/m3), (C)	
Test No.		Start-time	End-time	Elapsed Time (in min)	K-Factor (K=C/R)	x-axis	(TC)	ID No.	y axis
1	9/10/2022	6210.34	6213.34	180.00	0.00122	28.00	5040	R221670/1	34
2	9/10/2022	6213.34	6216.36	181.20	0.00103	64.00	11597	R221670/2	66
3	9/10/2022	6216.36	6221.78	325.20	0.00120	85.67	27859	R221670/3	103
4	16/10/2022	6249.91	6252.92	180.60	0.00102	53.00	9571.8	R221671/1	54
5	16/10/2022	6252.92	6255.92	180.00	0.00114	77.33	13920	R221671/2	88
6	16/10/2022	6255.92	6261.94	361.20	0.00116	71.33	25766	R221671/3	83
					0.00113				

K-Factor to be inputted in LD-5R (corrected 1 decimal point):

110

100

90

80

Jug/m3)

0.00

20.00

40.00 60.00

Count/Minute (R)

80.00

100.00

Dust Concentration(C)

By Linear Regression of y on x:

slope, mh= 1.1948 intercept,ch= -4.2432

\*Correlation Coefficient,R= 0.9806

Verification Test Result: <u>Strong Correlation</u>, <u>Results were accepted</u>.

\* If the Correlation Coefficient, R is <0.5. Checking and Reverification are required.

Verified By: Field Supervisor Date: 19-10-2022









Unit C, 11/F, Ford Glory Plaza, Nos. 37–39 Wing Hong Street, Cheung Sha Wan, Kowloon.



Tel. : (852) 2698 6833 Fax.: (852) 2698 9383

## Sibata LD-5R K-Factor Verification Test by Total Suspended Particulates HVS Test Report

16-Oct-22

Verification Test Date:

9-Oct-22

Next Verification Test Date:

15-Oct-23

Unit-under-Test- Model No.

Sibata LD-5R

Unit-under-Test Serial No.

882109

Our Report Refrence No.

RPT-22-HVS-0015

Standard Equipment Information		
Verification Equipment Type	Tisch TSP	Tisch HVS
vermeation Equipment Type	HVS	Calibrator
Standard Equipment Model No.	TE-5170X	TE-5025A
Equipment serial no.	MFC 1049	3465
Last Calibration Date	28-Sep-22	28-Jun-22
Next Calibration Date	28-Nov-22	29-Jun-23

Verification Test No.	Date	Time		K-Factor	Counts/ Minute (R)	Total Counts	TSP Sample	Dust Concentration (ug/m3), (C)	
	Duc	Start-time	End-time	Elapsed Time (in min)	K-Factor (K=C/R)	x-axis	(TC)	ID No.	y axis
1	9/10/2022	6210.34	6213.34	180.00	0.00083	41.00	7380	R221670/1	34
2	9/10/2022	6213.34	6216.36	181.20	0.00100	65.67	11899	R221670/2	66
3	9/10/2022	6216.36	6221.78	325.20	0.00107	96.33	31328	R221670/3	103
4	16/10/2022	6249.91	6252.92	180.60	0.00104	52.00	9391.2	R221671/1	54
5	16/10/2022	6252.92	6255.92	180.00	0.00122	72.33	13020	R221671/2	88
6	16/10/2022	6255.92	6261.94	361.20	0.00113	73.00	26368	R221671/3	83
			<u> </u>		0.00105				<u> </u>

K-Factor to be inputted in LD-5R (corrected 1 decimal point):

1.0

By Linear Regression of y on x:

slope, mh= 1.2732

intercept,ch= -13.6573

\*Correlation Coefficient,R=

Verification Test Result: Strong Correlation, Results were accepted.

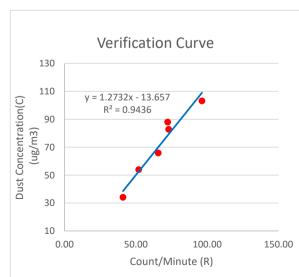
0.9714

\* If the Correlation Coefficient, R is <0.5. Checking and Reverification are required.

Verified By:

Date: 19-10-2022

Field Supervisor







Website: www.acuityhk.com



Unit C, 11/F, Ford Glory Plaza, Nos. 37–39 Wing Hong Street, Cheung Sha Wan, Kowloon.



Tel. : (852) 2698 6833 Fax.: (852) 2698 9383

## PC-3A(E) K-Factor Verification Test by Total Suspended Particulates HVS Test Report

Verification Test Date:

9-Oct-22

16-Oct-22

Next Verification Test Date:

8-Oct-23

Unit-under-Test- Model No.

PC-3A(E)

Unit-under-Test Serial No.

JC-220710221

Our Report Refrence No.

RPT-22-HVS-0033

Calibration Location:

Emax

Standard Equipment Information								
Verification Equipment Type	Tisch TSP	Tisch HVS						
verification Equipment Type	HVS	Calibrator						
Standard Equipment Model No.	TE-5170X	TE-5025A						
Equipment serial no.	MFC 1049	3465						
Last Calibration Date	28-Sep-22	28-Jun-22						
Next Calibration Date	28-Nov-22	29-Jun-23						

Verification Date	Date	Time			K-Factor	Counts/ Minute (R)	Total Counts	TSP Sample	Dust Concentration (ug/m3), (C)
Test No.		Start-time	End-time	Elapsed Time (in min)	K-Factor (K=C/R)	x-axis	(TC)	ID No.	y axis
1	9/10/2022	6210.34	6213.34	180.00	0.00088	39	6960	R221670/1	34
2	9/10/2022	6213.34	6216.36	181.20	0.00094	70	12624	R221670/2	66
3	9/10/2022	6216.36	6221.78	325.20	0.00094	109	35555	R221670/3	103
4	16/10/2022	6249.91	6252.92	180.60	0.00094	57	10354	R221671/1	54
5	16/10/2022	6252.92	6255.92	180.00	0.00095	92	16620	R221671/2	88
6	16/10/2022	6255.92	6261.94	361.20	0.00095	87	31545	R221671/3	83
					0.00094				

K-Factor to be inputted in PC-3A(E) (corrected 1 decimal point):

0.94

By Linear Regression of y on x:

slope, mh= 0.9766

intercept,ch= -2.7104

0.9996 \*Correlation Coefficient,R=

Verification Test Result: Strong Correlation, Results were accepted.

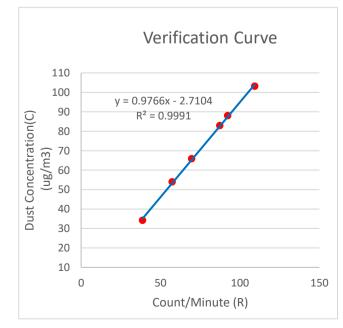
\* If the Correlation Coefficient, R is <0.5. Checking and Re-

verification are required.

Verified By:

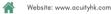
Date: 19-10-2022

Field Supervisor











Unit C, 11/F, Ford Glory Plaza, Nos. 37–39 Wing Hong Street, Cheung Sha Wan, Kowloon.



Tel. : (852) 2698 6833 Fax.: (852) 2698 9383

## PC-3A(E) K-Factor Verification Test by Total Suspended Particulates HVS Test Report

Verification Test Date: 9-Oct-22 16-Oct-22

Next Verification Test Date: 15-Oct-23 Unit-under-Test- Model No. PC-3A(E) Unit-under-Test Serial No. JC-2110283 Our Report Refrence No. RPT-22-HVS-0022

Standard Equipment Information		
Verification Equipment Type	Tisch TSP	Tisch HVS
vermeation Equipment Type	HVS	Calibrator
Standard Equipment Model No.	TE-5170X	TE-5025A
Equipment serial no.	MFC 1049	3465
Last Calibration Date	28-Sep-22	28-Jun-22
Next Calibration Date	28-Nov-22	29-Jun-23

Verification Test No.	Date	Time			K-Factor	Counts/ Minute (R)	Total Counts	TSP Sample	Dust Concentration (ug/m3), (C)
		Start-time	End-time	Elapsed Time (in min)	K-Factor (K=C/R)	x-axis	(TC)	ID No.	y axis
1	9/10/2022	6210.34	6213.34	180.00	0.00085	40.33	7260	R221670/1	34
2	9/10/2022	6213.34	6216.36	181.20	0.00100	65.67	11899	R221670/2	66
3	9/10/2022	6216.36	6221.78	325.20	0.00112	92.33	30027	R221670/3	103
4	16/10/2022	6249.91	6252.92	180.60	0.00097	55.33	9993.2	R221671/1	54
5	16/10/2022	6252.92	6255.92	180.00	0.00098	89.67	16140	R221671/2	88
6	16/10/2022	6255.92	6261.94	361.20	0.00098	84.33	30461	R221671/3	83
					0.00098				

K-Factor to be inputted in PC-3A(E) (corrected 1 decimal point):

By Linear Regression of y on x:

slope, mh= 1.1781 intercept,ch= -12.6747

\*Correlation Coefficient,R= 0.9852

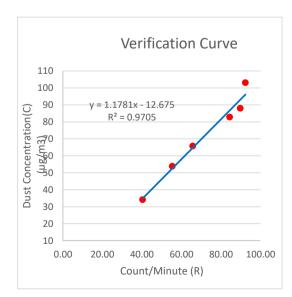
Verification Test Result: <u>Strong Correlation</u>, <u>Results were accepted</u>.

\* If the Correlation Coefficient, R is <0.5. Checking and Reverification are required.

Verified By:

Field Supervisor

Date: 19-10-2022



## Certificate of Calibration

for

Description:

Sound Level Meter

Manufacturer:

NTi Audio

Type No.:

XL2 (Serial No.: A2A-09696-E0)

Microphone:

ACO 7052 (Serial No.:68840)

Preamplifier:

NTi Audio M2211 MA220 (Serial No.:5287)

Submitted by:

Customer:

Acumen Environmental Engineering and Technologies Co.

Address:

Unit D, 12/F, Ford Glory Plaza,

Nos. 37-39 Wing Hong Street,

Cheung Sha Wan, Kowloon, Hong Kong

Upon receipt for calibration, the instrument was found to be:

Within

Outside

the allowable tolerance.

The test equipment used for calibration are traceable to National Standards via:

- The Government of The Hong Kong Special Administrative Region Standard & Calibration Laboratory

Date of receipt: 24 March 2022

Date of calibration: 26 March 2022

Calibrated by:

Calibration Technician

Date of issue: 26 March 2022

Certified by:

E-mail: inquiry@aa-lab.com

Mr. Ng Yan Wa aboratory Manager

Certificate No.: APJ21-161-CC001

Page 1 of 4



## 1. Calibration Precaution:

- The unit-under-test (UUT) was allowed to stabilize in the laboratory for over 24 hours, and switched on to warm up for over 10 minutes before the commencement of the test.
- The results presented are the mean of 3 measurements at each calibration point.

## 2. Calibration Conditions:

Air Temperature:

22.6°C

Air Pressure:

1006 hPa

Relative Humidity:

74.5 %

## 3. Calibration Equipment:

Type

Serial No.

Calibration Report Number

Traceable to

Multifunction Calibrator

B&K 4226

2288467

AV200041

HOKLAS

## 4. Calibration Results

Sound Pressure Level

Reference Sound Pressure Level

Setting of Unit-under-test (UUT)			Applied value		UUT Reading,	IEC 61672 Class 1	
Range, dB	Freq.	Weighting	Time Weighting	Level, dB	Frequency, Hz	dB	Specification, dB
30-130	dBA	SPL	Fast	94	1000	94.1	±0.4

## Linearity

Setting of Unit-under-test (UUT)			Applied value		UUT Reading,	IEC 61672 Class 1	
Range, dB	Freq. W	Veighting	Time Weighting	Level, dB	Frequency, Hz	dB	Specification, dB
				94		94.1	Ref
30-130	dBA	SPL	Fast	104	1000	104.1	±0.3
				114		114.1	±0.3

## Time Weighting

Setting of Unit-under-test (UUT)			Applied value		<b>UUT</b> Reading,	IEC 61672 Class 1	
Range, dB	Freq.	Weighting	Time Weighting	Level, dB	Frequency, Hz	dB	Specification, dB
30-130	dBA	SPL	Fast	94	1000	94.1	Ref
30-130	dDA	SFL	Slow	94	1000	94.1	±0.3

Certificate No.: APJ21-161-CC001

A) \*L Page 2 of 4

Room 422, Leader Industrial Centre, 57-59 Au Pui Wan Street, Fo Tan, Shatin, N.T., Hong Kong Tel: (852) 2668 3423 Fax: (852) 2668 6946

Homepage: http://www.aa-lab.com

E-mail: inquiry@aa-lab.com



## Frequency Response

## Linear Response

Sett	Setting of Unit-under-test (UUT)				ied value	UUT Reading,	IEC 61672 Class 1
Range, dB	Freq. W	eighting	Time Weighting	Level, dB	Frequency, Hz	dB	Specification, dB
					31.5	94.0	±2.0
					63	94.1	±1.5
					125	94.1	±1.5
					250	94.0	±1.4
30-130	dB	SPL	Fast	94	500	94.1	±1.4
					1000	94.1	Ref
					2000	94.3	±1.6
11 =					4000	94.9	±1.6
					8000	93.6	+2.1; -3.1

## A-weighting

Sett	Setting of Unit-under-test (UUT)			Applied value		UUT Reading,	IEC 61672 Class 1
Range, dB	Freq. W	eighting	Time Weighting	Level, dB	Frequency, Hz	dB	Specification, dB
					31.5	54.7	-39.4 ±2.0
					63	67.9	-26.2 ±1.5
					125	78.0	-16.1 ±1.5
				250	85.4	-8.6 ±1.4	
30-130	dBA	dBA SPL	Fast	94	500	90.9	-3.2 ±1.4
					1000	94.1	Ref
					2000	95.5	+1.2 ±1.6
					4000	95.9	+1.0±1.6
					8000	92.5	-1.1+2.1; -3.1

## C-weighting

Sett	Setting of Unit-under-test (UUT)				ied value	UUT Reading,	IEC 61672 Class 1
Range, dB	Freq. W	eighting	Time Weighting	Level, dB	Frequency, Hz	dB .	Specification, dB
					31.5	91.0	-3.0 ±2.0
					63	93.2	-0.8 ±1.5
					125	93.9	-0.2 ±1.5
				-	250	94.0	-0.0 ±1.4
30-130	dBC	SPL	Fast	94	500	94.1	-0.0 ±1.4
					1000	94.1	Ref
					2000	94.1	-0.2 ±1.6
					4000	94.1	-0.8 ±1.6
					8000	90.6	-3.0 +2.1: -3.1

Certificate No.: APJ21-161-CC001



Page 3 of 4



## 5. Calibration Results Applied

The results apply to the particular unit-under-test only. All calibration points are within manufacture's specification as IEC 61672 Class 1.

Uncertainties of Applied Value:

94 dB	31.5 Hz	± 0.05
	63 Hz	± 0.05
	125 Hz	± 0.05
	250 Hz	± 0.05
	500 Hz	± 0.05
	1000 Hz	± 0.05
-	2000 Hz	± 0.05
_	4000 Hz	± 0.05
	8000 Hz	± 0.10
104 dB	1000 Hz	± 0.05
114 dB	1000 Hz	± 0.05

The uncertainties are evaluated for a 95% confidence level.

#### Note:

The values given in this certification only related to the values measured at the time of the calibration and any uncertainties quoted will not allow for the equipment long-term drift, variations with environmental changes, vibration and shock during transportation, overloading, mis-handling, or the capability of any other laboratory to repeat the calibration. (A+A)\*L shall not be liable for any loss or damage resulting from the use of the equipment.

SOUR TESTING LABORATION IN THE STREET OF THE

E-mail: inquiry@aa-lab.com

Page 4 of 4

## Certificate of Calibration

for

Description:

Sound Level Meter

Manufacturer:

NTi Audio

Type No.:

XL2 (Serial No.: A2A-09696-E0)

Microphone:

ACO 7052 (Serial No.:68914)

Preamplifier:

NTi Audio MA220 (Serial No.:10390)

Submitted by:

Customer:

Acuity Sustainability Consulting Limited

Address:

Unit E, 12/F, Ford Glory Plaza,

Nos. 37-39 Wing Hong Street,

Cheung Sha Wan, Kowloon, Hong Kong

Upon receipt for calibration, the instrument was found to be:

Within (31.5Hz – 4kHz)

☐ Outside

the allowable tolerance.

The test equipment used for calibration are traceable to National Standards via:

- The Government of The Hong Kong Special Administrative Region Standard & Calibration Laboratory

Date of receipt: 30 March 2023

Date of calibration: 04 April 2023

Date of NEXT calibration: 03 April 2024

Calibrated by:

Calibration Technician

Certified by:

Mr. Ng Yan Wa Kaboratory Manager

Date of issue: 04 April 2023

Certificate No.: APJ22-164-CC002

NR TESTING LABORATION OF THE PROPERTY OF THE P

Page 1 of 4

# Acoustics and Air Testing Laboratory Co. Ltd. 聲學及空氣測試實驗室有限公司

#### 1. Calibration Precaution:

- The unit-under-test (UUT) was allowed to stabilize in the laboratory for over 24 hours, and switched on to warm up for over 10 minutes before the commencement of the test.
- The results presented are the mean of 3 measurements at each calibration point.

## 2. Calibration Conditions:

Air Temperature:

21.5 °C

Air Pressure:

1005 hPa

Relative Humidity:

71.4 %

## 3. Calibration Equipment:

Type

Serial No.

Calibration Report Number

Traceable to

**Multifunction Calibrator** 

B&K 4226

2288467

AV220061

HOKLAS

#### 4. Calibration Results

Sound Pressure Level

Reference Sound Pressure Level

Setting of Unit-under-test (UUT)			Applied value		UUT Reading,	IEC 61672 Class 1	
Range, dB	Freq. V	Veighting	Time Weighting	Level, dB	Frequency, Hz	dB	Specification, dB
30-130	dBA	SPL	Fast	94	1000	94.1	±0.4

## Linearity

Setting of Unit-under-test (UUT)			Applied value		UUT Reading,	IEC 61672 Class 1	
Range, dB	Freq. W	eighting	Time Weighting	Level, dB	Frequency, Hz	dB	Specification, dB
				94		94.1	Ref
30-130	dBA	SPL	Fast	104	1000	104.1	±0.3
				114		114.1	±0.3

## Time Weighting

Setting of Unit-under-test (UUT)			Applied value		UUT Reading,	IEC 61672 Class 1	
Range, dB	Freq. W	eighting	Time Weighting	Level, dB	Frequency, Hz	dB	Specification, dB
30-130	dBA	SPL	Fast	94	1000	94.1	Ref
30-130	UDA	SPL	Slow	94	1000	94.1	±0.3

Certificate No.: APJ22-164-CC002

(A+A) \*L Page 2 of 4

Homepage: http://www.aa-lab.com

E-mail: inquiry@aa-lab.com



## Frequency Response

## Linear Response

Setting of Unit-under-test (UUT)			Applied value		UUT Reading,	IEC 61672 Class 1	
Range, dB	Freq. We	eighting	Time Weighting	Level, dB	Frequency, Hz	dB	Specification, dB
					31.5	94.3	±2.0
			63	94.3	±1.5		
				125	94.3	±1.5	
30-130	dB	SPL	Fast	94	250	94.2	±1.4
30-130	db	SFL			500	94.2	±1.4
					1000	94.1	Ref
					2000	93.8	±1.6
					4000	93.1	±1.6

## A-weighting

Sett	Setting of Unit-under-test (UUT)			Applied value		UUT Reading,	IEC 61672 Class 1
Range, dB	Freq. W	eighting	Time Weighting	Level, dB	Frequency, Hz	dB	Specification, dB
					31.5	55.0	-39.4 ±2.0
			63	68.2	-26.2 ±1.5		
		BA SPL	Fast	94	125	78.2	-16.1 ±1.5
30-130	dBA				250	85.6	-8.6 ±1.4
30-130	UDA	SIL	Tast		500	91.0	-3.2 ±1.4
					1000	94.1	Ref
					2000	95.0	+1.2 ±1.6
					4000	94.1	$+1.0\pm1.6$

## C-weighting

Setting of Unit-under-test (UUT)				Applied value		UUT Reading,	IEC 61672 Class 1
Range, dB	Freq. W	eighting	Time Weighting	Level, dB	Frequency, Hz	dB	Specification, dB
30-130		SPL	Fast	94	31.5	91.3	-3.0 ±2.0
					63	93.5	-0.8 ±1.5
					125	94.1	-0.2 ±1.5
	dBC				250	94.2	$-0.0\pm1.4$
	dbc				500	94.2	$-0.0 \pm 1.4$
					1000	94.1	Ref
					2000	93.6	-0.2 ±1.6
					4000	92.3	-0.8 ±1.6

Certificate No.: APJ22-164-CC002



Page 3 of 4



#### 5. Calibration Results Applied

The results apply to the particular unit-under-test only. All calibration points are within manufacture's specification as IEC 61672 Class 1.

Uncertainties of Applied Value:

94 dB	31.5 Hz	± 0.15
	63 Hz	± 0.10
	125 Hz	± 0.05
	250 Hz	± 0.05
	500 Hz	± 0.05
	1000 Hz	± 0.05
	2000 Hz	± 0.05
	4000 Hz	± 0.05
104 dB	1000 Hz	± 0.05
114 dB	1000 Hz	± 0.05

The uncertainties are evaluated for a 95% confidence level.

#### Note:

The values given in this certification only related to the values measured at the time of the calibration and any uncertainties quoted will not allow for the equipment long-term drift, variations with environmental changes, vibration and shock during transportation, overloading, mis-handling, or the capability of any other laboratory to repeat the calibration. (A+A)\*L shall not be liable for any loss or damage resulting from the use of the equipment.



Page 4 of 4

Homepage: http://www.aa-lab.com

Certificate No. D224349E



## CALIBRATION CERTIFICATE

Product : SOUND CALIBRATOR

Type : NC-75

Serial number : 34724243

Manufacturer : RION CO., LTD.

Calibration quantities : Sound pressure level (with reference standard microphone)

Calibration method : Measured by specified secondary standard microphone

according to JCSS calibration procedure specified by RION.

Ambient conditions : Temperature 23.9 °C, Relative humidity 49 %,

Static pressure 99.9 kPa

Calibration date : 05/07/2022 (DD/MM/YYYY)

Calibration location : 3-20-41 Higashimotomachi, Kokubunji, Tokyo 185-8533, Japan

RION CO., LTD. Calibration Room

We hereby certify that the results of this calibration were as follows.

Issue date: 11/07/2022 (DD/MM/YYYY)

Junichi Kawamura
Manager
Quality Assurance Section,
Quality Assurance Department,
Environmental Instrument Division,
RION CO., LTD.

3-20-41 Higashimotomachi, Kokubunji,

Tokyo 185-8533, Japan

This certificate is based on article 144 of the Measurement Law and indicates the result of calibration in accordance with measurement standards traceable to Primary Measurement Standards (National Standards) which realizes the physical units of measurement according to the International System of Units (SI).

The accreditation symbol is attestation of which the result of calibration is traceable to Primary Measurement Standards (National Standards).

The certificate shall not be reproduced except in full, without the written approval of the issuing laboratory.

The calibration laboratory who issued this calibration certificate conforms to ISO/IEC 17025:2017.

This calibration certificate was issued by the calibration laboratory accredited by IAJapan who is a signatory to the Mutual Recognition Arrangement (MRA) of International Laboratory Accreditation Cooperation (ILAC) and Asia Pacific Accreditation Cooperation (APAC). This (These) calibration result(s) may be accepted internationally through ILAC/APAC MRA.



Certificate No. D224349E

## CALIBRATION RESULT

1. Sound pressure level (with reference standard microphone)

Measured	Expanded
value	uncertainty *1
93.99 dB	0.09 dB

Specified secondary standard microphone:

Type

: 4160

Serial number : 2973341

Reference Sound pressure: 2×10.5 Pa

\*1 Defines an interval estimated to have a level of confidence of approximately 95 %.

Coverage factor k=2

Calibration result is the calibration value in ambient conditions during calibration.

## BE OUT OF JCSS CALIBRATION

## 1. Frequency

Maaaunad	Measurement
Measured value	uncertainty (k=2)
1000.0 Hz	$3.9 \times 10^{-4}  \mathrm{Hz}$

Working measurement standard universal counter:

: 53132A

Serial number : MY40005574

(JCSS Calibration Certificate No. 21081499079575510)

#### 2. Total distortion

Measured	
value	181770
0.2 %	

Working measurement standard distortion meter:

: VA-2230A

Serial number : 11076061

(A2LA Calibration Certificate No. 1501-03080)

- closing -







# **Appendix B Baseline Monitoring Schedule**



	Ba	seline Enviro	nmental Mon	itoring Sched	lule	
C	M	T	February 2023	Th	D.J.	6-4
Sun	Mon	Tue	Wed	Thur	Fri	Sat
			1	2	3	4
5	6	7	8	9	10	11
12	13	14	15	16	17	18
19	20	21	22	23	24	25
26	Baseline Air Quality and Noise Monitoring (DM-1, DM-2, DM-3, DM-4a, NM-2, NM-3, NM-4a)	Baseline Air Quality and Noise Monitoring (DM-1, DM-2, DM-3, DM-4a, NM-2, NM-3, NM-4a)				
			March 2023			
Sun	Mon	Tue	Wed	Thur	Fri	Sat
5  Baseline Air Quality and Noise Monitoring (DM-1, DM-2, DM-3, DM-4a, NM-2, NM-3, NM-4a)  12  Baseline Air Quality and Noise Monitoring (DM-1, DM-2, DM-3, DM-4a, NM-2, NM-3, NM-4a)	Baseline Air Quality and Noise Monitoring (DM-1, DM-2, DM-3, DM-4a, NM-2, NM-3, NM-4a)  13	7 Baseline Air Quality and Noise Monitoring (DM-1, DM-2, DM-3, DM-4a, NM-2, NM-3, NM-4a)  14	Baseline Air Quality and Noise Monitoring (DM-1, DM-2, DM-3, DM-4a, NM-2, NM-3, NM-4a)  8  Baseline Air Quality and Noise Monitoring (DM-1, DM-2, DM-3, DM-4a, NM-2, NM-3, NM-4a)  15	2 Baseline Air Quality and Noise Monitoring (DM-1, DM-2, DM-3, DM-4a, NM-2, NM-3, NM-4a)  9 Baseline Air Quality and Noise Monitoring (DM-1, DM-2, DM-3, DM-4a, NM-2, NM-3, NM-4a)  16	Baseline Air Quality and Noise Monitoring (DM-1, DM-2, DM-3, DM-4a, NM-2, NM-3, NM-4a)  10  Baseline Air Quality and Noise Monitoring (DM-1, DM-2, DM-3, DM-4a, NM-2, NM-3, NM-4a)  17	4  Baseline Air Quality and Noise Monitoring (DM-1, DM-2, DM-3, DM-4a, NM-2, NM-3, NM-4a)  11  Baseline Air Quality and Noise Monitoring (DM-1, DM-2, DM-3, DM-4a, NM-2, NM-3, NM-4a)  18
26	27	28	29	30	31	

Air Quality Monitoring Station:
DM-1 - Tennis Court near Tin Ma Court
DM-2 - Chun Sing House, Tin Ma Court
DM-3 - Grace Methodist Church Kindergarten
DM-4 - Road pavement near Wang King House, Tin Wang Court

Noise Monitoring Station: NM-2 - Chun Sing House, Tin Ma Court NM-3 - Grace Methodist Church Kindergarten NM-4a - Road pavement near Wang King House, Tin Wang Court

## Contract No. 21/WSD/21

## Relocation of Diamond Hill Fresh Water and Salt Water Service Reservoirs to Caverns

I	Baseline Environmental Monito	oring Schedule (for Additional A	Air Quality Monitoring at DM-4	and Noise Monitoring at NM-4	4, NM-5 and NM-6) (Version 1.	1)
			May 2023			
Sun	Mon	Tue	Wed	Thur	Fri	Sat
	1	Baseline Air Quality and Noise Monitoring (DM-4, NM-4, NM-5, NM-6)	Baseline Air Quality and Noise Monitoring (DM-4, NM-4, NM-5, NM-6)	Baseline Air Quality and Noise Monitoring (DM-4, NM-4, NM-5, NM-6)	Baseline Air Quality and Noise Monitoring (DM-4, NM-4, NM-5, NM-6)	Baseline Air Quality and Noise Monitoring (DM-4, NM-4, NM-5, NM-6)
Baseline Air Quality and Noise Monitoring (DM-4, NM-4, NM-5, NM-6)	Baseline Air Quality and Noise Monitoring (DM-4, NM-4, NM-5, NM-6)	Baseline Air Quality and Noise Monitoring (DM-4, NM-4, NM-5, NM-6)	Baseline Air Quality and Noise Monitoring (DM-4, NM-4, NM-5, NM-6)	Baseline Air Quality and Noise Monitoring (DM-4, NM-4, NM-5, NM-6)	Baseline Air Quality and Noise Monitoring (DM-4, NM-4, NM-5, NM-6)	Baseline Air Quality and Noise Monitoring (DM-4, NM-4, NM-5, NM-6)
(Cancelled due to inclement weather)	Baseline Air Quality and Noise  Monitoring (DM-4, NM-4, NM-5, NM-6)	Baseline Air Quality and Noise Monitoring (DM-4, NM-4, NM-5, NM-6)	17	18	19	20
	22	23	24	25	26	27
Remark: Due to inclement weather on 14 May	29	30	31			

Noise Monitoring Stations: NM-4 - Block 6, Tsui Chuk Garden NM-5 - Wo Tin House, Shatin Pass Estate NM-6 - Sheung Fung Street Customs Staff Quarter

15 May 2023

Air Quality Monitoring Station: DM-4 - Block 6, Tsui Chuk Garden





## **Appendix C**

**Baseline 1-hour TSP Monitoring Results and Graphical Presentation** 



## **Appendix C - 1-hour TSP Monitoring Results**

DM-1 - Tennis Co	ourt near Tin	Ma Court	
Date	Time	Weather	Particulate Concentration (μg/m³)
	11:00		68
27 February 2023	12:00	Sunny	74
	13:00		77
	9:42		72
28 February 2023	10:42	Sunny	80
	11:42		79
	9:35		73
1 March 2023	10:35	Sunny	76
	11:35		83
	9:29		77
2 March 2023	10:29	Sunny	79
	11:29		84
	9:57		68
3 March 2023	10:57	Sunny	75
	11:57		74
	9:52		72
4 March 2023	10:52	Fine	78
	11:52		83
	9:56		70
5 March 2023	10:56	Sunny	72
	11:56		77
	10:47		83
6 March 2023	11:47	Sunny	74
	12:47		85
	10:43		84
7 March 2023	11:43	Sunny	78
	12:43		74
	11:49		84
8 March 2023	12:49	Sunny	72
	13:49		88
	10:39		83
9 March 2023	11:39	Sunny	73
	12:39		85
	13:13		76
10 March 2023	14:13	Sunny	84
	15:13		88
	9:57		68
11 March 2023	10:57	Sunny	76
	11:57		80
	15:30		69
12 March 2023	16:30	Cloudy	72
	17:30		73
		Minimum	68
		Maximum	88
		Average	77



DM-2 - Chun Sing House, Tin Ma Court							
Date	Time	Weather	Particulate Concentration (µg/m³)				
	10:14		58				
27 February 2023	11:14	Sunny	65				
	12:14		61				
	9:55		54				
28 February 2023	10:55	Sunny	59				
	11:55	1	67				
	9:52		53				
1 March 2023	10:52	Sunny	59				
	11:52	1 ·	64				
	10:08		59				
2 March 2023	11:08	Sunny	64				
ľ	12:08	1	67				
	10:19	1	54				
3 March 2023	11:19	Sunny	64				
	12:19	1 ´	55				
	10:11		51				
4 March 2023	11:11	Fine	56				
-	12:11	1 ····  -	65				
	10:17	<del>                                     </del>	52				
5 March 2023 11:17		Sunny	64				
		† ~	59				
	9:59		64				
6 March 2023	10:59	Sunny	55				
0 1/14/01/ 2023	11:59		62				
	9:54	<del>                                     </del>	62				
7 March 2023	10:54	Sunny	69				
/ Widicii 2023	11:54	Sumiy	55				
	9:55		64				
8 March 2023	10:55	Sunny	54				
6 Watch 2023	11:55	Sumiy	52				
	9:51	+	55				
9 March 2023	10:51	Sunny	67				
9 Iviaicii 2023	11:51	Sullily	59				
		+					
10 Manala 2022	9:57	C	55				
10 March 2023	10:57	Sunny	68				
	11:57	<del>                                     </del>	60				
11.14 1 2022	10:12	<b>↓</b>	68				
11 March 2023	11:12	Sunny	65				
	12:12	<del></del>	69				
12.14 1 2022	15:09	<b>∤</b>	50				
12 March 2023	16:09	Cloudy	52				
	17:09		49				
		Minimum	49				
		Maximum	69				
		Average	60				



DM-3 - Grace Me	thodist Chur	ch Kindergarten	
Date	Time	Weather	Particulate Concentration (µg/m³)
	9:02		64
27 February 2023	10:02	Sunny	54
·	11:02	1	69
	8:54		56
28 February 2023	9:54	Sunny	66
ĺ	10:54	1 1	69
	8:50		57
1 March 2023	9:50	Sunny	61
ľ	10:50	1 1	62
	9:04		56
2 March 2023	10:04	Sunny	69
	11:04	1 ´ F	68
	9:07		67
3 March 2023	10:07	Sunny	59
	11:07	1	66
	9:01		62
4 March 2023	10:01	Fine	54
-	11:01	1 ····	59
	9:10		54
5 March 2023	10:10	Sunny	60
5 1/10/01/ 2025	11:10		59
	9:08		55
6 March 2023	10:08	Sunny	59
0 1/14/01/ 2023	11:08		63
	9:10	<del>                                     </del>	53
7 March 2023	10:10	Sunny	57
7 1111111 2023	11:10	Sumy	65
	9:09		58
8 March 2023	10:09	Sunny	60
6 Water 2023	11:09	Sumiy	68
	9:05		63
9 March 2023	10:05	Sunny	67
9 Iviaicii 2023	11:05	Sullily	56
		<del>                                     </del>	
10 March 2022	9:09	Commerci	55
10 March 2023	10:09	Sunny	65
	11:09		64
11 M1 2022	9:15		60
11 March 2023	10:15	Sunny	67
	11:15	<del>                                     </del>	63
12 May 1 2022	10:06	<sub>C1</sub> ,	61
12 March 2023	11:06	Cloudy	62
	12:06		60
		Minimum	53
		Maximum	69
		Average	61



DM-4a - Road pa	vement near	Wang King Hous	se, Tin Wang Court
Date	Time	Weather	Particulate Concentration (µg/m <sup>3</sup> )
	9:33		60
27 February 2023	10:33	Sunny	66
,	11:33		61
	12:27		63
28 February 2023	13:27	Sunny	58
201 cordary 2023	14:27		68
	12:37		70
1 March 2023	13:37	Sunny	59
1 Waren 2025	14:37	Sumiy	66
	12:47		64
2 March 2023	13:47	Sunny	55
2 Iviaicii 2023	14:47	Sumiy	71
2 Manal 2022	12:55	Cumari L	62
3 March 2023	13:55	Sunny	69
	14:55		72
434 1 2022	12:56		68
4 March 2023	13:56	Fine	65
	14:56		60
	12:49		58
	13:49	Sunny	67
	14:49		59
	12:17		68
6 March 2023	13:17	Sunny	66
	14:17		73
	12:15		57
7 March 2023	13:15	Sunny	61
	14:15		68
	12:26		59
8 March 2023	13:26	Sunny	61
	14:26		67
	12:17		63
9 March 2023	13:17	Sunny	57
	14:17		60
	13:28		73
10 March 2023	14:28	Sunny	62
	15:28	]	58
	13:01		55
11 March 2023	14:01	Sunny	60
	15:01	1	72
	14:05		69
12 March 2023	15:05	Cloudy	61
	16:05	1	66
	10.00	Minimum	55
		Maximum	73
		Average	64
		Tivolage	υτ

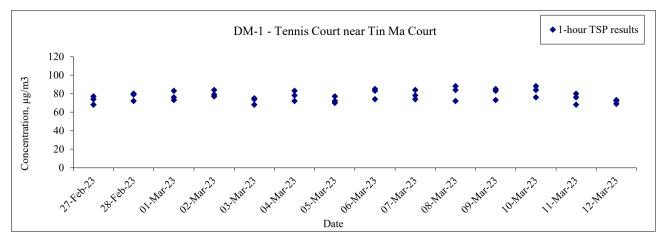


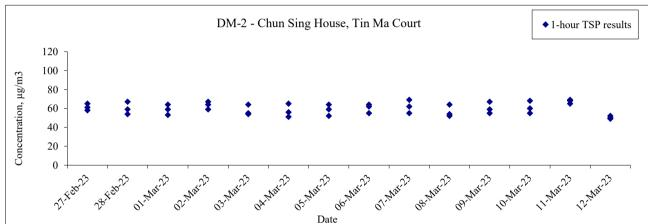
DM-4 - Block 6, Tsui Chuk Garden						
Date	Time	Weather	Particulate Concentration (µg/m³)			
	11:14		67			
2 May 2023	12:14	Fine	62			
	13:14	T	78			
	10:31		73			
3 May 2023	11:31	Fine	85			
•	12:31	1	79			
	10:44	1	79			
4 May 2023	11:44	Sunny	84			
•	12:44	1 ´	85			
	12:40		68			
5 May 2023	13:40	Sunny	74			
	14:40	1 - ······	82			
	11:01	<del>† †</del>	75			
6 May 2023	12:01	Fine	66			
5 111aj 2025	13:01	1 1110	68			
	8:10	<del>                                     </del>	52			
7 May 2023		Cloudy				
7 Way 2023	9:10 10:10	Cloudy	61 58			
9 M 2022	12:25	C11	49			
8 May 2023	13:25	Cloudy	56			
	14:25		52			
0.14 0.00	14:06	<b>↓  </b> -	75			
9 May 2023	15:06	Fine	68			
	16:06		63			
	12:33	<b>↓</b>	79			
10 May 2023	13:33	Fine	83			
	14:33		72			
	11:24	J L	67			
11 May 2023	12:24	Fine	75			
	13:24		78			
	9:23	_	60			
12 May 2023	10:23	Cloudy	67			
	11:23		74			
	10:37		64			
13 May 2023	11:37	Cloudy	58			
	12:37	T	61			
	11:02		65			
15 May 2023	12:02	Fine	78			
Ţ	13:02	1 h	70			
	12:34	<del>                                     </del>	65			
16 May 2023	13:34	Fine	72			
·	14:34	1 <sup></sup>	69			
	11.51	Minimum	49			
		Maximum	85			
		Average	69			
		Average	UZ			

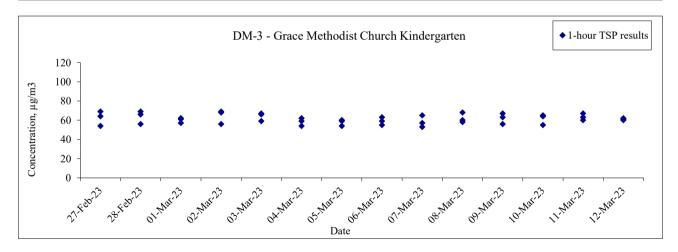




## Baseline 1-hour TSP Concentration Level



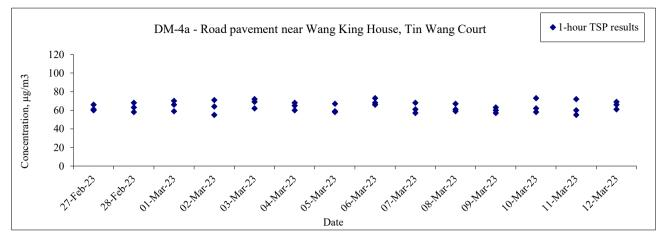


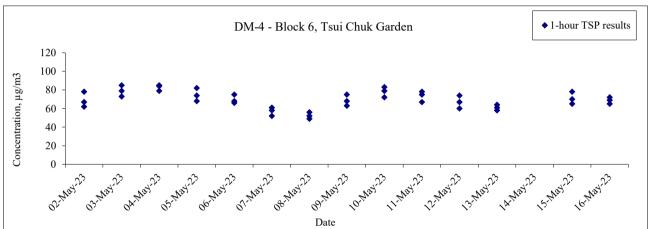






## Baseline 1-hour TSP Concentration Level









## **Appendix D**

**Baseline Noise Monitoring Results and Graphical Presentation** 



## **Appendix D - Baseline Noise Monitoring Results**

Daytime Noise Level at Chun Sing House, Tin Ma Court (NM-2)

Date	Weather	Start Time		ı	dB(A)	
Duic	TT Catrici		Leq	L10	L90	Leq(30min)
		10:15	71.3	72.4	69.9	
		10:20	70.8	72.3	69.3	
27 Feb 2023	Sunny	10:25	71.4	72.8	70.0	71.3
27.160.2025	10:30	71.8	73.2	70.6	71.5	
	10:35	71.0	73.0	69.4		
		10:40	71.5	74.1	70.2	
		9:57	71.9	74.3	69.4	
		10:02	72.7	75.5	70.2	
28 Feb 2023	Sunny	10:07	71.6	74.2	69.3	72.8
201002023	Sumiy	10:12	73.3	75.3	70.0	72.0
		10:17	73.1	76.0	70.4	
		10:22	73.9	75.9	71.1	
		9:54	71.3	73.8	68.2	
		9:59	69.0	71.8	67.7	
1 Mar 2023	Sunny	10:04	71.4	73.5	68.5	70.2
1 Wai 2023	Summy	10:09	70.6	72.7	68.1	70.2
		10:14	68.7	71.4	67.5	
		10:19	69.1	72.7	68.4	
		10:12	69.6	72.3	67.1	71.7
		10:17	71.3	73.4	68.8	
2 Mar 2023	Sunny	10:22	71.9	74.5	68.1	
2 IVIai 2023	Sullily	10:27	73.4	75.6	69.4	
		10:32	72.3	75.0	69.2	
		10:37	70.4	73.6	67.7	
		10:23	70.5	72.6	68.4	
		10:28	72.1	74.1	69.5	
3 Mar 2023	Sunny	10:33	69.8	73.4	67.7	70.6
3 Wai 2023	Sullily	10:38	69.5	72.8	67.1	70.0
		10:43	69.9	72.4	67.6	
		10:48	71.2	74.3	68.0	
		10:16	69.1	71.5	67.8	
		10:21	69.6	72.1	67.4	
4 Mar 2023	Fine	10:26	71.1	73.5	68.2	69.9
7 IVIAI 2023	THIC	10:31	70.3	72.8	67.4	U7.7
		10:36	69.2	71.8	68.0	
		10:41	69.7	72.0	67.7	
		10:20	68.6	71.2	66.5	
		10:25	68.3	70.7	66.1	
5 Mar 2023	Sunny	10:30	68.0	71.1	66.7	68.8
J 1VIAI 2023	Sullily	10:35	70.2	72	67.2	00.0
		10:40	68.9	71.5	66.9	
		10:45	68.4	70.6	65.6	

Date	Weather	Start Time	dB(A)				
Buie	· · · · · · · · · · · · · · · · · · ·		Leq	L10	L90	Leq(30min)	
		10:05	71.1	73.4	68.5		
6 Mar 2023 Sunny	10:10	72.2	73.9	69.8			
	10:15	70.7	72.8	68.4	70.5		
	10:20	69.5	72.0	68.1	70.5		
		10:25	69.6	72.7	67.5		
		10:30	69.3	71.9	67.3		
		10:01	70.2	72.0	67.9		
		10:06	69.9	71.5	67.5		
7 M - :: 2022	C	10:11	70.9	71.9	68.1	70.5	
7 Mar 2023	Sunny	10:16	70.4	72.2	68.2	70.5	
		10:21	70.6	71.8	68.0		
		10:26	70.7	72.1	68.7		
		10:03	70.6	72.8	68.5		
		10:08	71.4	73.1	68.9		
		10:13	72.1	73.4	69.0		
8 Mar 2023	Sunny	10:18	72.4	73.8	69.5	71.5	
		10:23	71.7	73.3	68.8		
		10:28	70.6	72.0	68.1		
		9:53	71.2	72.8	68.9		
		9:58	70.4	71.8	68.5		
		10:03	71.6	72.7	69.2		
9 Mar 2023	Sunny	10:08	72.8	73.6	68.1	71.4	
		10:13	71.7	73.0	68.1		
			70.2	72.9	68.6		
		10:18 10:02	70.2	71.6	67.6		
			69.4				
		10:07		70.8	66.9		
10 Mar 2023	Sunny	10:12	69.6	71.0	67.4	69.7	
		10:17	69.8	70.8	67.6		
		10:22	69.3	71.5	67.5		
		10:27	70.2	71.3	67.7		
		10:16	69.6	71.0	66.9		
		10:21	70.3	72.4	67.7		
11 Mar 2023	Sunny	10:26	71.5	72.7	68.0	70.8	
	,	10:31	70.4	72.0	68.1		
		10:36	70.8	72.3	67.5		
		10:41	71.9	72.8	66.4		
		16:10	67.3	70.2	63.6		
		16:15	68.4	72.4	64.9		
12 Mar 2023	Cloudy	16:20	68.9	73.6	64.3	69.1	
12 IVIAI 2023	Cloudy	16:25	70.2	72.4	66.2	07.1	
		16:30	69.2	73.1	64.5		
		16:35	70.1	73.6	63.6		
		•	•	•	Min:	68.8	
					Max:	72.8	

70.6

Average:



Daytime Noise Level at Grace Methodist Church Kindergarten (NM-3)

Date	Weather	Start Time				
Duic	,, cather		Leq	L10	L90	Leq(30min)
		9:07	65.4	68.9	57.9	
		9:12	66.1	69.6	58.4	
27 Feb 2023	Sunny	9:17	66.4	69.8	58.6	66.2
27 1 00 2023	Sumiy	9:22	65.8	69.0	59.2	00.2
		9:27	66.1	69.3	58.2	
		9:32	67.0	70.1	58.9	
		9:01	66.4	68.5	56.6	
		9:06	65.8	67.9	56.1	
28 Feb 2023	Sunny	9:11	66.1	68.3	56.5	66.8
201002020	Sumi	9:16	67.6	70.0	57.4	00.0
		9:21	67.2	69.7	58.0	
		9:26	67.4	70.3	57.8	
		8:54	65.8	68.5	56.2	
		8:59	67.5	69.9	58.5	
1 Mar 2023	Sunny	9:04	67.1	69.3	57.1	66.8
1 14141 2023	Julily	9:09	66.0	68.8	56.7	00.0
		9:14	67.7	70.0	58.4	
		9:19	66.4	68.9	58.7	
		9:10	65.9	68.6	56.1	
		9:15	66.3	68.3	56.6	
2 Mar 2023	Sunny	9:20	65.6	68.2	56.0	65.9
2 17141 2023		9:25	66.7	67.9	55.8	05.5
		9:30	64.9	67.0	55.3	
		9:35	65.7	67.4	55.9	
		9:15	65.9	68.0	56.9	
		9:20	64.1	67.3	54.4	
3 Mar 2023	Sunny	9:25	65.5	67.6	55.7	64.9
2 1.141 2023	Sami	9:30	63.3	66.8	54.9	01.7
		9:35	65.2	67.9	56.4	
		9:40	64.8	67.2	54.7	
		9:09	63.8	67.1	54.4	
		9:14	65.5	67.8	55.7	
4 Mar 2023	Fine	9:19	64.0	66.9	54.8	64.9
		9:24	65.2	67.4	55.5	
		9:29	64.7	67.6	55.8	
		9:34	65.8	68.1	56.2	
		9:17	64.4	68.1	55.4	
		9:22	63.1	66.9	54.0	
5 Mar 2023	Sunny	9:27	63.8	66.4	53.8	63.6
2023	Samiy	9:32	62.3	65.9	54.2	03.0
		9:37	64.1	66.8	54.9	
		9:42	63.5	67.5	53.3	

Date	Weather	Start Time dB(A)						
Buie	· · · · · · · · · · · · · · · · · · ·		Leq	L10	L90	Leq(30min)		
		9:12	64.1	67.9	54.8			
6 Mar 2023		9:17	65.4	68.7	55.5			
	Sunny	9:22	64.8	68.4	53.5	65.1		
		9:27	65.5	68.6	54.6			
		9:32	64.7	68.2	55.2			
		9:37	65.9	67.7	54.7			
		9:17	65.8	68.3	56.7			
		9:22	64.1	67.7	55.1			
7 Mar 2023	Sunny	9:27	65.8	68.0	55.3	64.8		
, 1,141 2020	2 4	9:32	64.0	67.2	54.9			
		9:37	64.7	67.5	55.0			
		9:42	64.2	66.9	54.6			
		9:13	64.7	67.7	55.1			
		9:18	65.8	69.5	56.4			
8 Mar 2023	Sunny	9:23	65.0	68.3	55.9	65.1		
6 Wai 2023	Sumiy	9:28	64.9	68.1	55.5	03.1		
		9:33	65.6	68.6	56.0			
		9:38	64.3	67.8	55.4			
		9:09	64.0	67.4	54.2			
		9:14	65.2	68.1	55.0			
9 Mar 2023	Sunny	9:19	64.8	67.9	55.8	65.0		
9 Mar 2023	Sumy	9:24	65.2	68.7	55.9	63.0		
		9:29	65.7	68.9	56.5			
		9:34	65.2	68.2	56.1			
	Sunny	9:14	64.0	67.4	55.0			
		9:19	64.9	68.4	55.6			
10 Mar 2023		9:24	64.5	68.1	54.7	64.8		
10 Mar 2023		9:29	64.2	67.3	54.9	04.8		
		9:34	65.1	68.7	55.7			
		9:39	65.8	69.4	55.4			
		9:18	64.7	68.1	54.6			
		9:23	65.9	68.4	55.1			
11 Mar 2023	Sunny	9:28	64.2	67.5	54.3	65.1		
11 IVIAI 2023	Sunny	9:33	66.0	68.9	55.6	03.1		
		9:38	65.5	68.3	55.2			
		9:43	64.1	67.6	54.7			
		10:23	63.6	68.1	58.1			
12 Mar 2023		10:28	64.5	69.4	60.2			
	Clauder	10:33	63.1	67.1	58.2	640		
	Cloudy	10:38	64.7	69.6	59.2	64.0		
		10:43	63.6	68.4	60.2			
		10:48	64.1	68.8	58.1			
l		1			Min:	63.6		
					Max:	66.8		
						65.0		

65.2

Average:

Contract No. 21/WSD/21 Relocation of Diamond Hill Fresh Water and Salt Water Service Reservoirs to Caverns





Daytime Noise Level at Road pavement near Wang King House, Tin Wang Court (NM-4a)

Daytime Noise	Level at Road	pavement near w	ear Wang King House, Tin Wang Court (NM-4a)  dB(A)							
-					aB(	A)	1			
Date	Weather	Start Time	Leq	L10	L90	Leq(30min)	With Free-Field correction			
		9:33	68.5	70.0	57.8					
		9:38	70.4	71.6	60.2					
27 E-1, 2022	C	9:43	70.9	72.7	60.0	70.0	72.0			
27 Feb 2023	Sunny	9:48	68.3	69.9	57.4	70.0	73.0			
		9:53	71.0	72.8	60.5					
		9:58	69.9	71.8	58.5					
		12:28	69.4	71.7	57.0					
		12:33	68.7	70.6	56.6					
20 Eak 2022	Cymmy	12:38	68.1	70.4	56.9	60.0	72.0			
28 Feb 2023	Sunny	12:43	69.6	72.0	58.4	69.0	72.0			
		12:48	69.3	71.4	57.7					
		12:53	68.8	71.6	57.2					
		12:40	69.1	71.6	59.0					
		12:45	68.6	70.8	57.9					
1 14 2022	C	12:50	68.3	70.3	57.8	60.0	71.8			
1 Mar 2023	Sunny	12:55	68.8	71.4	58.1	68.8				
		13:00	68.3	71.1	57.5					
		13:05	69.4	72.0	58.9					
		12:49	68.8	72.1	56.2					
		12:54	67.7	71.3	55.6					
2.14 2022	Sunny	12:59	69.5	72.7	57.0	68.5	71.5			
2 Mar 2023		13:04	69.1	72.0	56.4					
		13:09	67.9	71.4	55.5					
		13:14	67.5	71.7	54.8					
		12:58	68.5	72.4	55.7					
		13:03	69.5	72.5	56.8					
3 Mar 2023	Cymny	13:08	69.2	72.1	57.1	69.8	72.8			
3 Iviai 2023	Sunny	13:13	71.8	73.3	56.2	09.8	12.0			
		13:18	69.3	72.8	56.0					
		13:23	69.5	73.1	56.5					
		12:58	69.6	72.5	56.4					
		13:03	70.7	73.2	57.1					
4 Mar 2022	Fine	13:08	68.5	72.1	55.9	69.8	72.0			
4 Mar 2023	rine	13:13	69.1	72.5	55.7	09.8	72.8			
		13:18	70.6	73.7	56.1					
		13:23	69.9	73.6	55.3					
		12:53	70.4	72.3	56.0					
		12:58	69.6	71.8	55.6	69.2				
5 Man 2022	Cymmy	13:03	68.5	72.5	55.1		72.2			
5 Mar 2023	Sunny	13:08	68.3	71.9	54.7		72.2			
		13:13	69.3	72.8	54.1					
		13:18	69.0	72.1	54.5					

			dB(A)					
Date	Weather	Start Time	Leq	L10	L90	Leq(30min)	With Free-Fiel correction	
		12:20	69.7	72.2	57.5			
		12:25	70.2	73.7	57.9	70.5		
6 Mar 2023	Sunny	12:30	70.6	72.5	58.3		73.5	
0 Mai 2023	Sullily	12:35	71.3	73.8	57.0	70.5	13.3	
		12:40	70.0	72.1	56.5			
		12:45	70.9	73.0	56.8			
		12:21	71.8	73.0	56.8			
		12:26	71.0	72.2	56.6			
7 Mar 2023	Sunny	12:31	70.1	71.4	55.1	70.7	73.7	
/ Wai 2023	Sullify	12:36	68.4	71.2	54.8	70.7	13.1	
		12:41	70.5	72.0	55.4			
		12:46	71.5	72.6	55.9			
		12:27	70.6	71.0	56.6			
		12:32	69.7	72.9	56.3		72.9	
8 Mar 2023	Sunny	12:37	68.4	72.1	55.8	69.9		
6 Iviai 2023	Sullify	12:42	71.9	73.8	56.1	09.9		
		12:47	68.3	72.7	55.4	]		
		12:52	69.6	73.5	56.0			
		12:21	69.3	72.5	56.4			
		12:26	68.2	71.4	56.2			
9 Mar 2023	Sunny	12:31	69.8	73.9	57.5	69.4	72.4	
9 Wai 2025	Sullily	12:36	70.5	73.3	55.8	09.4	12.4	
		12:41	68.6	70.9	55.7			
		12:46	69.4	71.8	56.7			
		13:31	68.1	72.0	55.2	70.4	73.4	
		13:36	68.8	72.7	56.6			
10 Mar 2023	Sunny	13:41	71.9	73.6	58.7			
10 Mai 2025	Sunny	13:46	70.5	74.1	57.9			
		13:51	71.0	74.6	56.0			
		13:56	70.8	73.9	56.5			
		13:03	70.7	72.5	56.2			
		13:08	71.0	73.3	57.5			
11 Mar 2023	Sunny	13:13	70.1	72.8	56.5	70.0	73.0	
11 IVIAI 2023	Summy	13:18	68.8	72.4	56.4	70.0	75.0	
		13:23	69.5	71.9	55.2			
		13:28	69.2	72.7	55.5			
		14:10	67.1	70.4	64.3			
		14:15	68.1	71.6	63.1			
12 Mar 2023	Cloudy	14:20	68.4	71.9	63.9	68.3	71.3	
12 IVIAI 2023	Cloudy	14:25	68.0	71.4	63.4	00.3	/1.5	
		14:30	68.9	72.6	64.1			
		14:35	69.0	73.1	63.6			
					Min:	68.3	71.3	
					Max:	70.7	73.7	
					Average:	69.6	72.6	



Daytime Noise Level at Block 6, Tsui Chuk Garden (NM-4)

Date	Weather	Start Time				
Date	Weather		Leq	L10	L90	Leq(30min)
		11:15	65.1	66.2	63.9	
2 May 2023		11:20	65.7	66.7	64.3	
	Fine	11:25	65.4	66.6	64.0	65.3
2 111aj 2023	1 1110	11:30	65.3	66.4	64.3	00.3
		11:35	65.0	66.1	63.6	
		11:40	65.4	67.1	63.1	
		10:35	64.4	66.0	63.1	
		10:40	65.2	66.8	63.4	
3 May 2023	Fine	10:45	64.7	65.9	63.5	65.0
3 Way 2023	Time	10:50	65.0	66.4	63.5	05.0
		10:55	64.9	66.8	62.9	
		11:00	65.5	67.0	63.6	
		10:47	64.6	66.2	63.5	
		10:52	64.6	66.8	63.9	
4 May 2023	Sunny	10:57	64.1	65.2	63.3	64.8
4 May 2023	Sumiy	11:02	64.9	65.8	63.4	04.8
		11:07	65.1	66.4	64.2	
		11:12	65.3	66.1	63.9	
		12:44	65.7	66.6	63.0	
		12:49	65.1	66.5	63.4	
5 May 2023	Sunny	12:54	64.6	65.8	63.2	64.8
3 Way 2023		12:59	64.2	65.3	63.0	04.8
		13:04	65.0	67.2	62.7	
		13:09	63.8	65.1	62.6	
		11:05	65.1	66.6	64.0	
		11:10	65.4	67.0	63.9	
6 May 2023	Fine	11:15	64.7	65.9	63.7	64.9
0 Way 2023	LIHE	11:20	64.6	65.5	62.8	U <del>1</del> .7
		11:25	64.9	66.1	63.3	
		11:30	64.5	65.8	62.7	
		8:14	60.2	61.6	58.6	
		8:19	60.9	62.4	59.0	
7 May 2023	Cloudy	8:24	60.5	62.2	59.1	60.6
1 Way 2023	Cloudy	8:29	60.2	62.5	58.4	00.0
		8:34	61.1	63.0	59.5	
		8:39	60.8	62.5	58.7	
		12:27	64.0	66.6	63.1	
		12:32	65.3	65.9	62.5	
8 May 2023	Cloudy	12:37	65.1	66.4	63.7	64.7
0 May 2023	Cloudy	12:42	65.4	66.1	63.6	U <del>1</del> ./
		12:47	64.0	66.0	63.0	
		12:52	64.4	66.2	62.7	

Date	Weather	Start Time	dB(A)				
Bute			Leq	L10	L90	Leq(30min)	
		14:10	64.4	65.7	62.9		
9 May 2023		14:15	65.0	66.1	63.1		
	Fine	14:20	64.1	65.9	62.8	64.6	
<i>xy</i>		14:25	65.0	66.4	63.5		
		14:30	64.8	65.6	63.3		
		14:35	63.9	65.2	63.0		
		12:39	64.9	65.8	63.0		
		12:44	65.2	66.7	63.3		
10 May 2023	Fine	12:49	66.6	66.9	64.4	65.5	
		12:54	66.0	66.5	64.0		
		12:59	64.8	65.9	63.5		
		13:04	65.0	65.8	63.2		
		11:29	64.8	66.0	63.4		
		11:34	64.7	66.1	64.0		
11 May 2023	Fine	11:39	65.1	66.5	63.7	64.8	
11 May 2023	1 1110	11:44	64.7	65.8	63.8	00	
		11:49	64.9	65.7	63.5		
		11:54	64.4	65.2	63.1		
		9:26	64.0	66.7	63.6		
		9:31	64.7	65.3	63.1		
12 May 2023	Cloudy	9:36	64.5	66.1	63.4	64.6	
12 Way 2023	Cloudy	9:41	65.4	66.6	62.9	04.0	
		9:46	64.0	65.8	62.7		
		9:51	65.1	65.4	63.0		
		10:39	65.4	66.7	64.1		
	Cloudy	10:44	64.8	66.2	63.3		
13 May 2023		10:49	64.1	65.9	63.4	64.8	
13 Way 2023		10:54	64.7	66.0	62.9	04.0	
		10:59	65.7	66.4	63.8		
		11:04	64.1	65.8	63.5		
		11:06	64.6	65.9	63.3		
		11:11	65.1	65.8	64.3		
15 May 2023	Fine	11:16	65.1	65.9	64.1	65.4	
13 Way 2023	Time	11:21	65.5	66.1	64.7	03.4	
		11:26	66.5	67.8	64.8		
		11:31	65.1	66.2	63.8		
		12:38	64.2	65.2	63.0		
		12:43	64.4	65.5	63.2		
16 May 2023	Fine	12:48	64.3	65.4	62.9	64.4	
10 Way 2023	THIC	12:53	64.3	65.6	62.8	U <b>-1.</b> -T	
		12:58	64.6	65.7	63.3		
		13:03	64.4	65.6	63.2		
					Min:	60.6	
					Max:	65.5	
					· .	616	

64.6

Average:



Daytime Noise Level at Wo Tin House, Shatin Pass Estate (NM-5)

Date	Weather	Start Time	dB(A)					
Date	Weather	Start Time	Leq	L10	L90	Leq(30min)		
		9:14	65.3	68.8	56.2			
		9:19	63.9	67.6	55.9			
2 May 2023	Fine	9:24	64.5	68.1	54.1	64.4		
2 Way 2023	Tille	9:29	62.5	67.9	56.4	04.4		
		9:34	65.3	69.0	54.9			
		9:39	64.1	68.3	56.7			
		8:48	68.1	70.0	55.1			
		8:53	69.2	71.1	55.5			
3 May 2023	Fine	8:58	67.1	70.8	53.8	67.6		
3 May 2023	Tille	9:03	66.5	69.9	52.4	07.0		
		9:08	65.8	68.2	53.3			
		9:13	67.9	71.4	53.6			
		9:03	68.4	70.5	56.7			
		9:08	63.2	68.4	53.9			
4 May 2023	Cymmy	9:13	64.1	67.7	52.8	65.5		
4 May 2023	Sunny	9:18	64.9	68.1	55.2	03.3		
		9:23	64.5	67.6	54.1			
		9:28	65.6	68.3	54.9			
		14:08	63.9	67.3	56.8			
		14:13	63.3	66.9	56.0			
5 May 2023	Sunny	14:18	67.1	70.8	57.4	64.9		
3 May 2023		14:23	65.4	68.5	56.1	04.9		
		14:28	65.1	68.8	55.9			
		14:33	63.0	66.4	55.4			
		9:11	65.3	67.1	58.5			
		9:16	64.1	68.8	57.1			
6 May 2023	Fine	9:21	63.8	68.9	56.7	64.7		
0 Iviay 2023	1 IIIC	9:26	65.6	67.7	56.4	04.7		
		9:31	65.2	67.4	54.2			
		9:36	63.6	66.9	53.0			
		9:08	62.3	65.8	52.8			
		9:13	64.9	66.2	53.6			
7 May 2023	Cloudy	9:18	64.4	66.1	54.7	63.9		
1 Way 2025	Cloudy	9:23	63.7	65.5	52.6	03.9		
		9:28	65.0	68.4	53.9			
		9:33	62.5	66.0	52.5			
		9:22	67.5	70.4	54.6			
		9:27	64.5	67.0	53.8			
8 May 2023	Cloudy	9:32	66.2	68.5	54.7	65.3		
6 Way 2023	Cloudy	9:37	63.4	67.9	54.4	03.3		
		9:42	63.1	66.8	52.3			
		9:47	65.2	67.9	54.9			

15:19   65.8   68.4   54.0	Date	Weather	Start Time		1	dB(A)	
9 May 2023  Fine    15:24	24.0			Leq	L10	L90	Leq(30min)
9 May 2023   Fine   15:29   64.2   68.9   55.6   15:34   66.0   68.5   54.2   15:39   65.9   69.0   53.7   15:44   63.9   67.9   54.1   14:06   63.9   68.5   54.8   14:11   64.4   68.9   53.5   14:21   65.4   68.0   55.1   14:21   65.4   68.0   55.1   14:22   65.4   68.0   55.1   14:22   65.4   68.0   55.1   14:26   66.7   70.3   55.5   14:26   66.7   70.3   55.5   14:26   66.7   70.3   55.5   14:26   66.7   70.3   55.5   14:26   66.7   70.3   55.5   14:26   66.7   70.3   55.5   14:26   66.7   70.3   55.5   14:26   66.7   70.3   55.5   14:26   66.7   70.3   55.5   14:26   66.7   70.3   55.5   14:26   66.7   70.3   55.5   14:26   66.7   70.3   55.5   14:26   66.7   70.3   55.5   14:26   66.7   70.3   55.5   14:26   66.7   70.3   55.5   14:26   66.1   69.2   55.3   10:28   69.8   70.7   70.6   56.4   99.20   64.3   68.3   56.1   56.4   99.30   66.1   69.2   55.3   10:28   69.8   70.7   56.2   10:33   65.3   68.1   54.9   10:38   64.7   67.5   55.2   66.4   10:48   66.4   68.7   56.1   10:48   66.4   68.7   56.1   10:48   66.4   68.7   56.1   10:53   64.9   67.2   54.4   66.4   68.7   56.1   10:53   64.9   67.5   56.0   10:43   64.3   67.2   54.4   65.1   69.4   53.9   69.0   64.9   67.0   54.3   69.0   69.0   69.4   69.0   69.4   69.0   69.4   69.0   69.0   69.4   69.0   69.0   69.4   69.0							
9 May 2023 Fine    15:34	9 May 2023						
15:34   66.0   68.5   54.2     15:39   66.9   69.0   53.7     15:44   63.9   67.9   54.1     14:06   63.9   68.5   54.8     14:06   63.9   68.5   54.8     14:11   64.4   68.9   53.5     14:21   65.4   68.0   55.1     14:26   66.7   70.3   55.5     14:26   66.7   70.3   55.5     14:27   65.4   68.0   55.1     14:29   65.2   69.1   57.9     9:10   65.2   69.1   57.9     9:10   65.2   69.1   57.9     9:10   65.2   69.1   57.9     9:10   65.2   69.1   57.9     9:10   65.2   69.1   57.9     9:10   65.2   69.1   57.9     9:10   65.2   69.1   57.9     9:10   65.2   69.1   57.9     9:10   65.2   69.1   57.9     9:10   65.2   69.1   57.9     9:10   65.2   69.1   57.9     9:10   65.2   69.1   57.9     9:10   65.2   69.1   57.9     9:10   65.2   69.1   57.9     9:10   65.2   69.1   57.9     9:10   65.2   69.1   57.9     9:10   65.2   69.1   57.9     9:10   65.2   69.1   57.9     9:10   65.2   69.1   57.9     10:28   69.8   70.7   56.2     10:28   69.8   70.7   56.2     10:38   64.7   67.5   55.2     10:48   66.4   68.7   56.1     10:53   64.9   67.5   55.0     10:43   64.3   67.2   54.4     10:48   66.4   68.7   56.1     10:53   64.9   67.5   56.0     9:04   65.7   68.4   54.8     9:09   64.9   67.0   54.3     9:19   66.0   67.8   54.0     9:14   65.3   67.5   53.6     9:19   66.0   67.8   54.0     9:19   66.0   67.8   54.0     9:27   65.3   68.3   56.3     9:32   64.9   67.6   55.3     9:42   64.9   67.6   55.9     9:42   64.9   67.6   55.9     9:42   64.9   67.6   55.9     9:42   64.9   67.6   55.9     9:42   64.9   67.6   55.9     9:42   64.9   67.6   55.9     9:43   65.1   69.2   53.4     13:47   65.1   69.2   53.4     13:47   65.9   68.0   56.8     14:02   66.3   69.5   54.8     14:02   66.3   69.5   54.8     14:02   66.3   69.5   54.8     14:02   66.3   69.5   54.8     14:02   66.3   69.5   54.8     14:00   65.9   68.0   56.8		Fine					65.6
15:44   63.9   67.9   54.1     14:01   66.0   69.1   54.7     14:06   63.9   68.5   54.8     14:11   64.4   68.9   53.5     14:16   63.9   67.5   54.6     14:21   65.4   68.0   55.1     14:26   66.7   70.3   55.5     14:26   66.7   70.3   55.5     14:26   66.7   70.3   55.5     14:26   66.7   70.3   55.5     14:26   66.7   70.3   55.5     14:27   65.2   69.1   57.9     9:10   65.2   69.1   57.9     9:10   65.2   69.1   57.9     9:20   64.3   68.3   56.1     9:25   67.2   70.6   56.4     9:30   66.1   69.2   55.3     10:28   69.8   70.7   56.2     10:33   65.3   68.1   54.9     10:43   64.3   67.2   54.4     10:48   66.4   68.7   56.1     10:53   64.9   67.5   56.0     8:54   66.6   68.2   52.3     8:59   64.5   69.4   53.9     9:04   65.7   68.4   54.8     9:09   64.9   67.0   54.3     9:19   66.0   67.8   54.0     9:27   65.3   68.3   56.3     9:19   66.0   67.8   54.0     9:27   65.3   68.3   56.3     9:37   62.5   65.3   55.9     9:47   66.1   69.2   53.4     13:47   63.9   68.6   52.3     14:02   66.3   69.5   54.8     14:02   66.3   69.5   54.8     14:02   66.3   69.5   54.8     14:07   65.9   68.0   56.8     Min:   63.9	,,						
14:01							
Fine							
Fine							
10 May 2023 Fine    14:16							
14:16	10 May 2023	Fine					65.2
14:26   66.7   70.3   55.5	10 1/14/ 2020	1 1110					35.2
Fine Fine Fine Fine Fine Fine Fine Fine							
Fine					70.3		
Fine P:15   65.0   67.7   55.7   65.6					68.0	56.6	
11 May 2023   Fine			9:10	65.2	69.1		
9:20   64.3   68.3   56.1     9:25   67.2   70.6   56.4     9:30   66.1   69.2   55.3     10:28   69.8   70.7   56.2     10:33   65.3   68.1   54.9     10:38   64.7   67.5   55.2     10:43   64.3   67.2   54.4     10:48   66.4   68.7   56.1     10:53   64.9   67.5   56.0     8:54   66.6   68.2   52.3     8:59   64.5   69.4   53.9     9:04   65.7   68.4   54.8     9:09   64.9   67.0   54.3     9:14   65.3   67.5   53.6     9:19   66.0   67.8   54.0     9:27   65.3   68.3   56.3     9:32   64.9   67.6   56.3     9:37   62.5   65.3   55.9     9:42   64.9   67.2   55.9     9:47   66.1   69.3   56.7     9:52   65.6   68.8   54.8     13:47   63.9   68.6   52.3     13:47   63.9   68.6   52.3     14:02   66.3   69.5   54.8     14:02   66.3   69.5   54.8     14:02   66.3   69.5   54.8     14:07   65.9   68.0   56.8     Min:   63.9	11 May 2023	Fine	9:15	65.0	67.7	55.7	65.6
12 May 2023   Cloudy   Cloud	11 Way 2023	Tille	9:20	64.3	68.3	56.1	03.0
12 May 2023  Cloudy  C			9:25	67.2	70.6	56.4	
Cloudy    10:33			9:30	66.1	69.2	55.3	
12 May 2023  Cloudy  C		Cloudy	10:28	69.8	70.7	56.2	
12 May 2023    Cloudy			10:33	65.3	68.1	54.9	
10:43 64.3 67.2 54.4 10:48 66.4 68.7 56.1 10:53 64.9 67.5 56.0  8:54 66.6 68.2 52.3 8:59 64.5 69.4 53.9 9:04 65.7 68.4 54.8 9:09 64.9 67.0 54.3 9:14 65.3 67.5 53.6 9:19 66.0 67.8 54.0  9:27 65.3 68.3 56.3 9:32 64.9 67.6 56.3 9:37 62.5 65.3 55.9 9:42 64.9 67.2 55.9 9:47 66.1 69.3 56.7 9:52 65.6 68.8 54.8 13:42 65.1 69.2 53.4 13:47 63.9 68.6 52.3 13:47 63.9 68.6 52.3 13:57 62.7 66.8 51.8 14:02 66.3 69.5 54.8 14:07 65.9 68.0 56.8  Min: 63.9	12 May 2022		10:38	64.7	67.5	55.2	66.4
10:53 64.9 67.5 56.0  8:54 66.6 68.2 52.3  8:59 64.5 69.4 53.9  9:04 65.7 68.4 54.8  9:09 64.9 67.0 54.3  9:14 65.3 67.5 53.6  9:19 66.0 67.8 54.0  9:27 65.3 68.3 56.3  9:32 64.9 67.6 56.3  9:37 62.5 65.3 55.9  9:47 66.1 69.3 56.7  9:52 65.6 68.8 54.8  13:42 65.1 69.2 53.4  13:47 63.9 68.6 52.3  13:57 62.7 66.8 51.8  14:02 66.3 69.5 54.8  14:07 65.9 68.0 56.8  Min: 63.9	12 May 2023		10:43	64.3	67.2	54.4	00.4
8:54 66.6 68.2 52.3 8:59 64.5 69.4 53.9 9:04 65.7 68.4 54.8 9:09 64.9 67.0 54.3 9:14 65.3 67.5 53.6 9:19 66.0 67.8 54.0 9:27 65.3 68.3 56.3 9:32 64.9 67.6 56.3 9:37 62.5 65.3 55.9 9:42 64.9 67.2 55.9 9:47 66.1 69.3 56.7 9:52 65.6 68.8 54.8 13:42 65.1 69.2 53.4 13:47 63.9 68.6 52.3 13:57 62.7 66.8 51.8 14:02 66.3 69.5 54.8 14:07 65.9 68.0 56.8  Min: 63.9			10:48	66.4	68.7	56.1	
Cloudy    S:59			10:53	64.9	67.5	56.0	
13 May 2023 Cloudy 9:04 65.7 68.4 54.8 9:09 64.9 67.0 54.3 9:14 65.3 67.5 53.6 9:19 66.0 67.8 54.0 9:27 65.3 68.3 56.3 9:32 64.9 67.6 56.3 55.9 9:42 64.9 67.2 55.9 9:47 66.1 69.3 56.7 9:52 65.6 68.8 54.8 13:42 65.1 69.2 53.4 13:47 63.9 68.6 52.3 13:57 62.7 66.8 51.8 14:02 66.3 69.5 54.8 14:07 65.9 68.0 56.8 Min: 63.9			8:54	66.6	68.2	52.3	
Fine Pine Fine Pine Pine Pine Pine Pine Pine Pine P		Cloudy	8:59	64.5	69.4	53.9	
Fine    9:09	12 May 2022		9:04	65.7	68.4	54.8	65.6
Fine    9:19	13 May 2023		9:09	64.9	67.0	54.3	03.0
Fine 9:27 65.3 68.3 56.3 9:32 64.9 67.6 56.3 9:37 62.5 65.3 55.9 9:42 64.9 67.2 55.9 9:47 66.1 69.3 56.7 9:52 65.6 68.8 54.8 13:42 65.1 69.2 53.4 13:47 63.9 68.6 52.3 13:52 64.0 67.4 51.5 13:57 62.7 66.8 51.8 14:02 66.3 69.5 54.8 14:07 65.9 68.0 56.8 Min: 63.9			9:14	65.3	67.5	53.6	
Fine    9:32			9:19	66.0	67.8	54.0	
Fine 9:37 62.5 65.3 55.9 9:42 64.9 67.2 55.9 9:47 66.1 69.3 56.7 9:52 65.6 68.8 54.8 13:42 65.1 69.2 53.4 13:47 63.9 68.6 52.3 13:52 64.0 67.4 51.5 13:57 62.7 66.8 51.8 14:02 66.3 69.5 54.8 14:07 65.9 68.0 56.8 Min: 63.9			9:27	65.3	68.3	56.3	
Fine  9:42 64.9 67.2 55.9 9:47 66.1 69.3 56.7 9:52 65.6 68.8 54.8  13:42 65.1 69.2 53.4 13:47 63.9 68.6 52.3 13:52 64.0 67.4 51.5 13:57 62.7 66.8 51.8 14:02 66.3 69.5 54.8  14:07 65.9 68.0 66.9 66.0 66.0 66.0 66.0 66.0 66.0 66			9:32	64.9	67.6	56.3	
9:42 64.9 67.2 55.9  9:47 66.1 69.3 56.7  9:52 65.6 68.8 54.8  13:42 65.1 69.2 53.4  13:47 63.9 68.6 52.3  13:52 64.0 67.4 51.5  13:57 62.7 66.8 51.8  14:02 66.3 69.5 54.8  14:07 65.9 68.0 56.8  Min: 63.9	15 May 2022	Eina	9:37	62.5	65.3	55.9	65.0
9:52 65.6 68.8 54.8  13:42 65.1 69.2 53.4  13:47 63.9 68.6 52.3  13:52 64.0 67.4 51.5  13:57 62.7 66.8 51.8  14:02 66.3 69.5 54.8  14:07 65.9 68.0 56.8  Min: 63.9	13 May 2023	rine	9:42	64.9	67.2	55.9	63.0
Fine    13:42			9:47	66.1	69.3	56.7	
Fine    13:47			9:52	65.6	68.8	54.8	
16 May 2023 Fine 13:47 63.9 68.6 52.3 13:52 64.0 67.4 51.5 13:57 62.7 66.8 51.8 14:02 66.3 69.5 54.8 14:07 65.9 68.0 56.8 Min: 63.9					69.2		
Fine 13:52 64.0 67.4 51.5 64.8 13:57 62.7 66.8 51.8 64.8 14:02 66.3 69.5 54.8 14:07 65.9 68.0 56.8 Min: 63.9	16 May 2023		13:47		68.6		
13:57 62.7 66.8 51.8 64.8 14:02 66.3 69.5 54.8 14:07 65.9 68.0 56.8 Min: 63.9		D:					640
14:02 66.3 69.5 54.8 14:07 65.9 68.0 56.8 Min: 63.9		rine					04.8
14:07 65.9 68.0 56.8 Min: 63.9							
Min: 63.9							
	l.		1				63.9

Average:

65.3

Contract No. 21/WSD/21 Relocation of Diamond Hill Fresh Water and Salt Water Service Reservoirs to Caverns



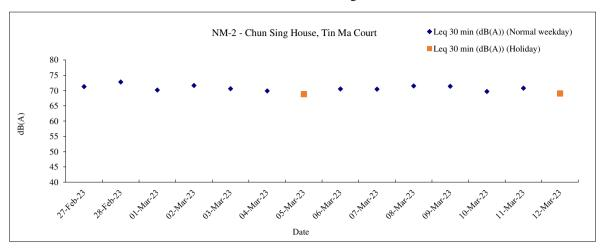
Daytime Noise Level at Sheung Fung Street Customs Staff Quarter (NM-6)

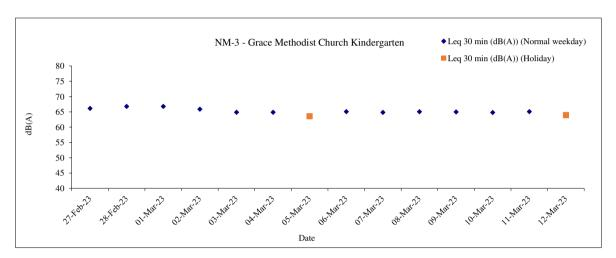
			dB(A)					
Date	Weather	Start Time	Leq	L10	L90	Leq(30min)	With Free-Fiel correction	
		10:02	69.2	72.3	56.4			
		10:07	70.2	73.5	56.1	1		
2.14 2022	ъ.	10:12	69.5	73.1	57.0	70.2	72.2	
2 May 2023	Fine	10:17	72.5	75.9	57.7	70.2	73.2	
		10:22	70.7	74.9	57.5			
		10:27	67.3	71.2	55.9			
		9:30	70.1	73.3	66.4			
		9:35	69.8	72.3	66.2			
2.14 2022	ъ.	9:40	71.1	74.5	64.9	60.6	72.6	
3 May 2023	Fine	9:45	68.4	72.0	56.4	69.6	72.6	
		9:50	69.0	72.6	55.8			
		9:55	68.9	72.1	55.6	1		
		9:45	66.0	71.4	56.3			
		9:50	70.8	73.5	55.5			
434 2022	C	9:55	70.2	72.9	57.0	69.6	72.6	
4 May 2023	Sunny	10:00	71.7	73.1	56.2		72.6	
		10:05	68.8	72.0	56.9			
		10:10	67.6	70.3	55.2			
		14:50	71.6	73.8	55.1			
		14:55	74.0	76.2	56.9		74.4	
5.14 2022	Sunny	15:00	69.4	72.8	55.4	71.4		
5 May 2023		15:05	70.5	73.3	54.9			
		15:10	69.0	72.1	55.2			
		15:15	71.8	74.2	57.0			
		9:58	67.5	71.4	56.5		50.0	
		10:03	66.1	70.9	55.6			
( ) f 2022	ъ.	10:08	71.4	73.7	55.9	60.2		
6 May 2023	Fine	10:13	69.8	72.6	58.1	69.3	72.3	
		10:18	70.2	74.5	59.0			
		10:23	69.1	72.9	57.9			
		9:59	67.7	70.7	53.0			
		10:04	68.2	71.4	54.2			
7.14 2022	Cl. 1	10:09	70.6	73.5	55.5	60.4	71.4	
7 May 2023	Cloudy	10:14	66.9	70.2	53.6	68.4	71.4	
		10:19	68.4	72.7	54.0			
		10:24	67.5	71.9	55.7			
		14:38	69.0	70.9	56.4			
		14:43	68.8	72.6	57.1	69.4		
0 M 2022	Cl. 1	14:48	71.3	73.8	57.2		70.4	
8 May 2023	Cloudy	14:53	70.6	73.0	56.9		72.4	
		14:58	67.5	71.6	57.5			
		15:03	68.2	70.5	58.1			

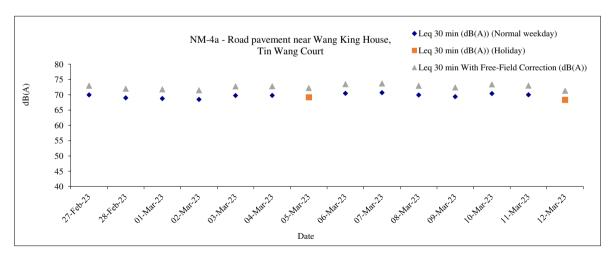
			dB(A)					
D-4-	W41	Ct - ut Time	Leq	L10	L90	Leq(30min)	With Free-Field	
Date	Weather	Start Time	71.0	72.0	50.5		correction	
		16:01 16:06	71.9 67.0	73.8 72.4	58.5 59.1			
		16:11	67.8	70.7	56.4			
9 May 2023	Fine	16:16	69.5	71.8	57.2	69.5	72.5	
		16:21	69.1	72.3	55.0			
		16:26	70.1	73.0	55.8			
		14:48	67.3	70.7	56.0			
		14:53	70.4	73.8	56.2			
		14:58	69.7	73.3	57.1			
10 May 2023	Fine	15:03	69.5	74.1	55.9	69.2	72.2	
		15:08	68.6	71.3	56.0			
		15:13	69.1	70.8	55.5			
		9:56	69.6	72.8	57.3			
		10:01	70.6	75.0	59.4			
4435 0000		10:06	69.3	73.1	58.6	<b>60.0</b>	72.0	
11 May 2023	Fine	10:11	66.9	70.4	56.5	69.0		
		10:16	69.0	74.6	57.0	- -		
		10:21	67.7	72.1	55.4			
		11:21	67.4	71.1	56.0			
		11:26	70.8	71.7	57.3			
12 M 2022	Cl 1	11:31	70.8	72.4	57.0	60.4	72.4	
12 May 2023	Cloudy	11:36	69.5	72.0	57.8	69.4	72.4	
		11:41	67.7	71.5	56.4			
		11:46	68.9	70.4	56.9			
		9:41	68.2	70.9	59.5		72.0	
		9:46	67.1	71.4	60.1	69.0		
13 May 2023	Cloudy	9:51	70.1	70.9	58.4			
13 Way 2023		9:56	70.5	71.2	60.3			
		10:01	69.3	70.8	59.9			
		10:06	67.8	70.2	59.3			
		10:06	70.6	73.8	58.9			
		10:11	69.2	72.2	57.7			
15 May 2023	Fine	10:16	69.6	72.8	58.4	70.0	73.0	
Ĵ		10:21	69.4	73.5	59.6			
		10:26	71.9	74.3	61.0			
		10:31	68.1	72.1	58.9			
		14:25	67.5	71.7	54.6			
		14:30	68.2	71.9	55.2			
16 May 2023	Fine	14:35	72.5	75.6	57.5	70.3	73.3	
-		14:40	69.0	73.0	57.4	-		
		14:45	72.5	75.6	56.8			
		14:50	69.3	72.3	57.5	60.4	71 4	
					Min:	68.4	71.4	
					Max:	71.4	74.4	
					Average:	69.6	72.6	



## Baseline Noise Monitoring Results

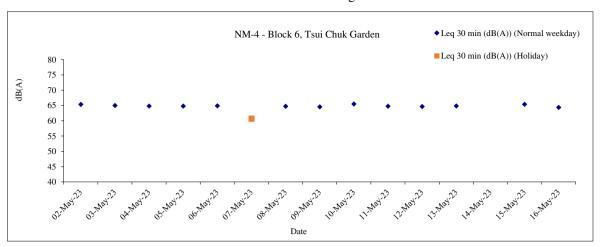


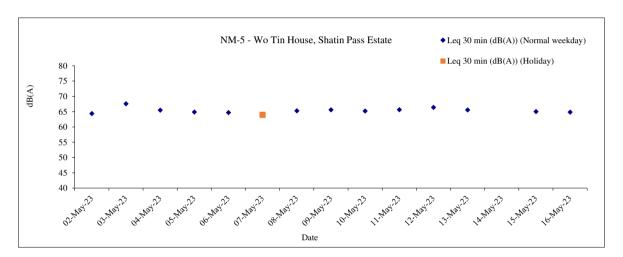


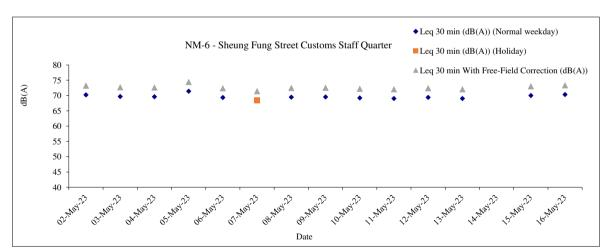




## Baseline Noise Monitoring Results











## **Appendix E**

**Extract of Meteorological Observations for Hong Kong** (Kai Tak Wind Station)





## $\label{lem:condition} \textbf{Appendix} \ \textbf{E} \ \textbf{-} \ \textbf{Extract} \ \textbf{of} \ \textbf{Meteorological} \ \textbf{Observations} \ \textbf{for} \ \textbf{Hong} \ \textbf{Kong} \ \textbf{(Kai Tak Wind Station)}$

Wind Direction





















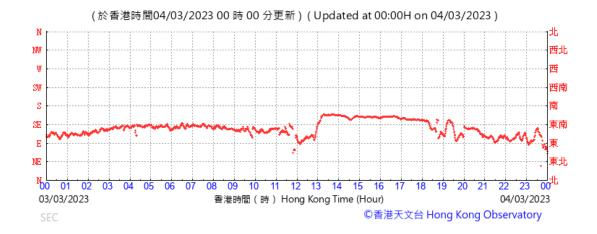








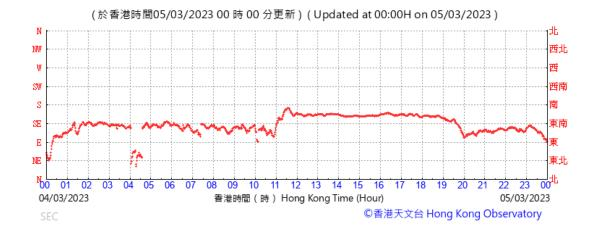
















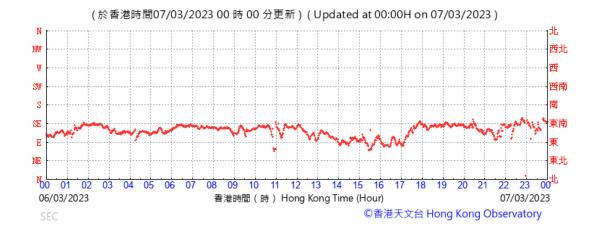
















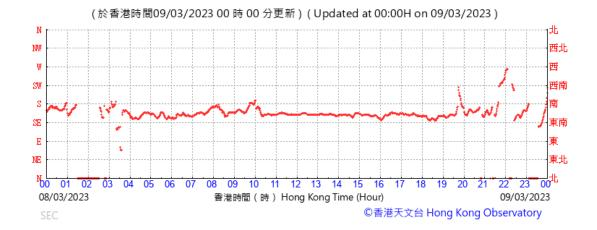
































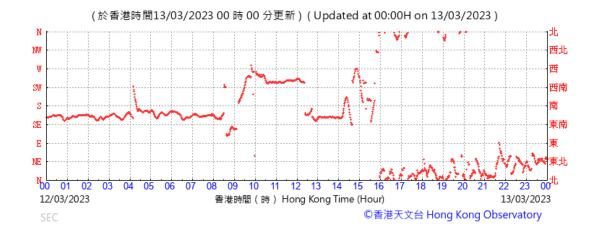








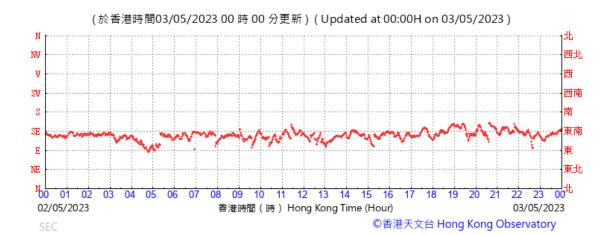








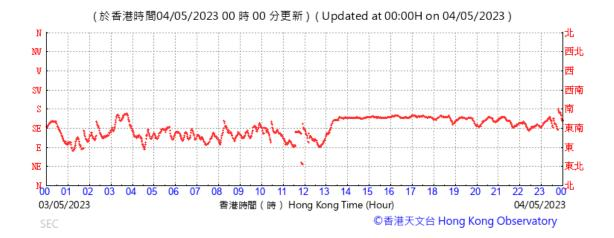


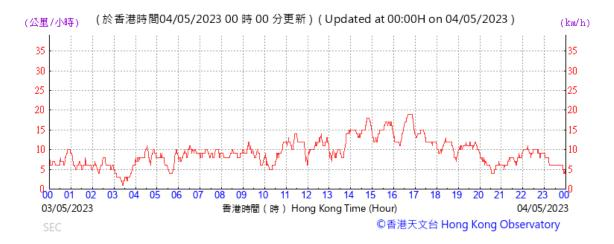








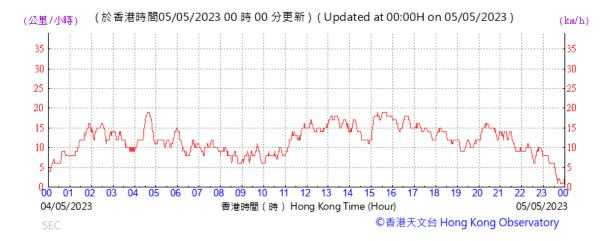






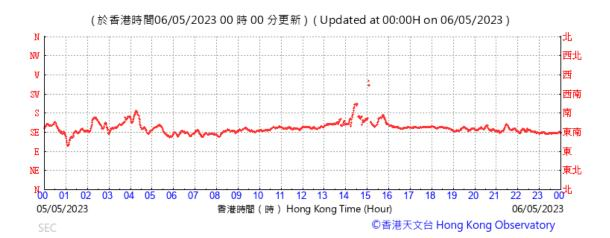


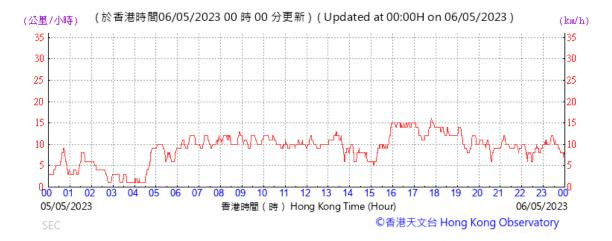






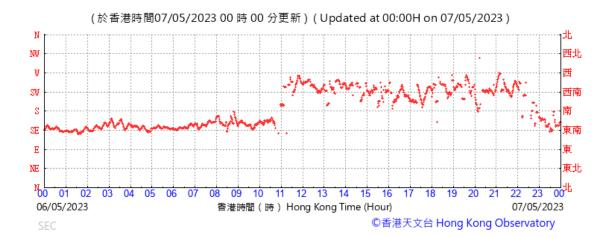








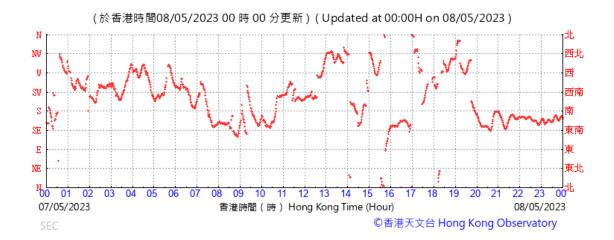


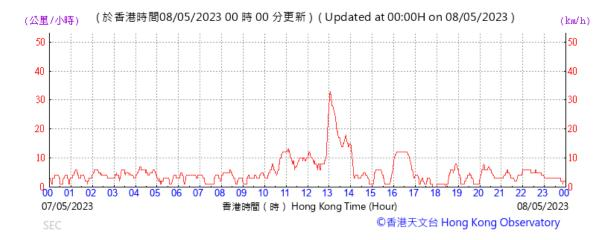






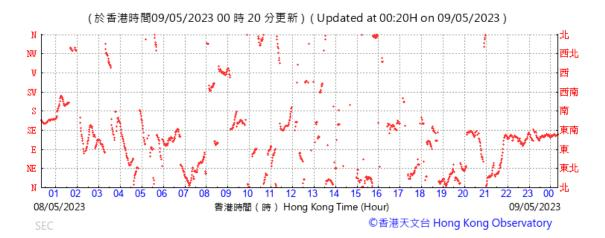








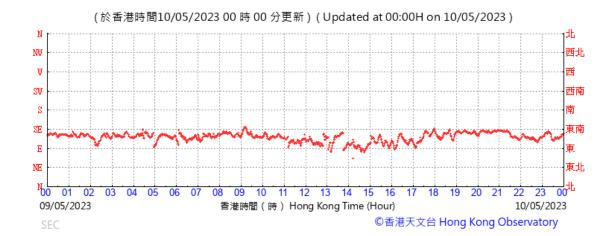


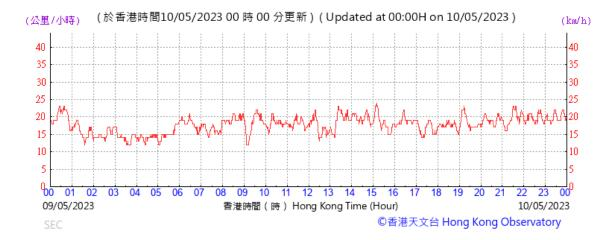








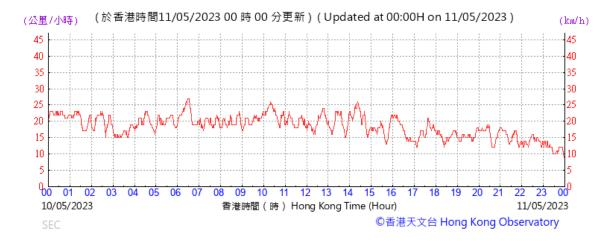






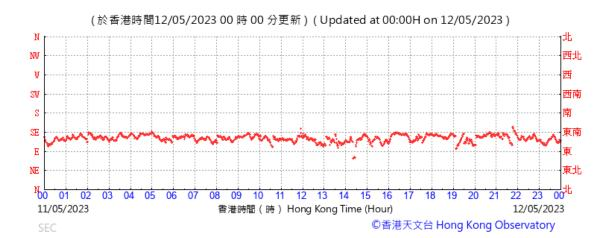


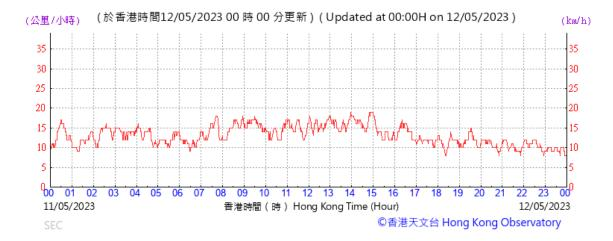






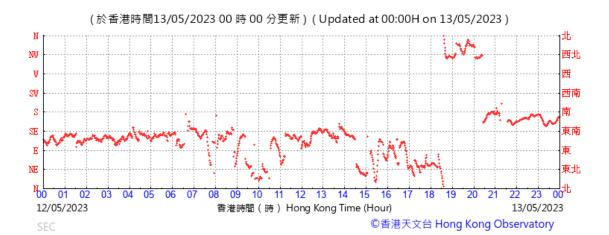


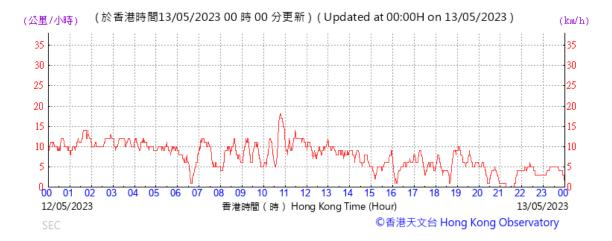






















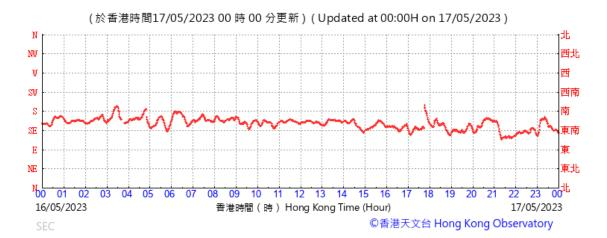














### **BELLA CHEUNG BIK CHING**

**From:** pphsu@epd.gov.hk

Sent: Wednesday, 10 May 2023 5:58 pm

**To:** F.C. Tsang

Cc: adrianlaw@umwelt.consulting; cre.wilsonlam@21wsd21.com; GEMINI LAM YEE

TING; Howard Chan; hyluk@epd.gov.hk; ivanting@umwelt.consulting; KENNY POON CHIN YU; PAUL YU CHI KUEN; re.howieho@21wsd21.com; Rona Yumul-Leaver; sre.alankwong@21wsd21.com; sre.kirklam@21wsd21.com; Tandy Tse Re: Contract No. 21/WSD/21 - Relocation of Diamond Hill Fresh Water and Salt

Water Service Reservoirs to Caverns (EP No. EP-602/2021): Proposal of Updating Air Quality and Noise Monitoring Stations for Baseline and Impact Monitoring

Dear Mr. Tsang,

Subject:

I refer to your email dated 2 May 2023 enclosing the revised Proposal of Updating Air Quality and Noise Monitoring Stations for Baseline and Impact Monitoring for our comment.

Please be advised that we have no further comment on the revised Proposal.

Grateful if you could submit one hardcopy to our EIAO register office for formal submission to the Director for approval.

Regards, Alice P.P. Hsu E(TS)42/EPD Tel:2835 1151

From: "F.C. Tsang" <FC.Tsang@aurecongroup.com>
To: "pphsu@epd.gov.hk" <pphsu@epd.gov.hk>

Cc: "hyluk@epd.gov.hk" <hyluk@epd.gov.hk>, "cre.wilsonlam@21wsd21.com" <cre.wilsonlam@21wsd21.com>,
"sre.alankwong@21wsd21.com" <sre.alankwong@21wsd21.com>, "sre.kirklam@21wsd21.com" <sre.kirklam@21wsd21.com>,
"re.howieho@21wsd21.com" <re.howieho@21wsd21.com>, KENNY POON CHIN YU <kenny.poon@chunwo.com>, PAUL YU
CHI KUEN <paul.yu@chunwo.com>, GEMINI LAM YEE TING <pamini.lam@chunwo.com>, "ivanting@umwelt.consulting"
<ivanting@umwelt.consulting>, "adrianlaw@umwelt.consulting" <adrianlaw@umwelt.consulting>, Tandy Tse
<Tandy.Tse@aurecongroup.com>, Rona Yumul <a href="Rona.Yumul@aurecongroup.com">Rona Yumul@aurecongroup.com</a>>

Date: 02/05/2023 17:11

Subject: Contract No. 21/WSD/21 - Relocation of Diamond Hill Fresh Water and Salt Water Service Reservoirs to Caverns (EP No. EP-602/2021): Proposal of Updating Air Quality and Noise Monitoring Stations for Baseline and Impact Monitoring

Dear Ms. Hsu,

Thank you for your comments on the Proposal of Updating Air Quality and Noise Monitoring Stations for Baseline and Impact Monitoring (Ref. No.: PAM-2.0, dated 12 April 2023).

We have removed Annex A from the Proposal and re-arrange the order of other annexes accordingly. Please download a copy of the revised Proposal (Ref. No. PAM-3.0) from the link below for your further review and comment.

https://drive.google.com/file/d/1NBr3gL5TyElVxCTxq1WGSyBsk9gyQEVb/view?usp=sharing

A copy of the IEC's verification letter of the revised Proposal is also attached for your reference.

#### F. C. Tsang

#### **Environmental Team Leader**

T: +852 2698 8060 | F: +852 2698 9383

fc.tsang@aurecongroup.com

Unit E, 12/F, Ford Glory Plaza, Nos. 37-39 Wing Hong Street, Cheung Sha Wan, Kowloon, Hong Kong www.aurecongroup.com





#### **DISCLAIMER**

The information contained in this communication from the sender is confidential. It is intended solely for use by the recipient and others authorized to receive it. If you are not the recipient, you are hereby notified that any disclosure, copying, distribution or taking action in relation of the contents of this information is strictly prohibited and may be unlawful.

From: pphsu@epd.gov.hk <pphsu@epd.gov.hk>

Sent: Tuesday, May 2, 2023 11:25 AM

To: F.C. Tsang <FC.Tsang@aurecongroup.com>

Cc: cre.wilsonlam@21wsd21.com; GEMINI LAM YEE TING <gemini.lam@chunwo.com>; Howard Chan <Howard.Chan@aurecongroup.com>; hyluk@epd.gov.hk; ivanting@umwelt.consulting; KENNY POON CHIN YU <kenny.poon@chunwo.com>; PAUL YU CHI KUEN <paul.yu@chunwo.com>; re.howieho@21wsd21.com; Rona Yumul <Rona.Yumul@aurecongroup.com>; sre.alankwong@21wsd21.com; sre.kirklam@21wsd21.com Subject: Re: Contract No. 21/WSD/21 - Relocation of Diamond Hill Fresh Water and Salt Water Service Reservoirs to Caverns (EP No. EP-602/2021): Proposal of Updating Air Quality and Noise Monitoring Stations for Baseline and Impact Monitoring

Dear Mr. Tsang,

I refer to your email below enclosing the Baseline Monitoring Report (Ref. No.: PAM-2.0 dated 12 April 2023) for Relocation of Diamond Hill Fresh Water and Salt Water Service Reservoirs to Caverns under Condition 3.3 of EP No.: EP602/2021.

Please kindly remove the Annex A from the Baseline Monitoring Report and re-arrange the order of other annexes accordingly.

Regards, Alice P.P. Hsu E(TS)42/EPD

Tel: 2835 1151

From: "F.C. Tsang" < FC. Tsang@aurecongroup.com > "pphsu@epd.gov.hk" <pphsu@epd.gov.hk> To:

"hyluk@epd.gov.hk" <hyluk@epd.gov.hk>, PAUL YU CHI KUEN <paul.yu@chunwo.com>, KENNY POON CHIN YU Cc:

<kenny.poon@chunwo.com>, GEMINI LAM YEE TING <gemini.lam@chunwo.com>, "cre.wilsonlam@21wsd21.com"

<cre.wilsonlam@21wsd21.com>, "sre.alankwong@21wsd21.com" <sre.alankwong@21wsd21.com>, "sre.kirklam@21wsd21.com"

<sre.kirklam@21wsd21.com>, "re.howieho@21wsd21.com" <re.howieho@21wsd21.com>, "ivanting@umwelt.consulting"

<ivanting@umwelt.consulting>, Rona Yumul <Rona.Yumul@aurecongroup.com>, Howard Chan

< Howard. Chan@aurecongroup.com >

Date: 17/04/2023 19:34

Subject: Contract No. 21/WSD/21 - Relocation of Diamond Hill Fresh Water and Salt Water Service Reservoirs to Caverns (EP

No. EP-602/2021): Proposal of Updating Air Quality and Noise Monitoring Stations for Baseline and Impact Monitoring

Dear Ms. Hsu,

In response to the EPD's comments on the Baseline Monitoring Report (your ref. () in Ax(1) to EP 2/K11/Q/236, dated 28 March 2023), we have prepared a "Proposal of Updating Air Quality and Noise Monitoring Stations for Baseline ad Impact Monitoring" for your review. Please download a copy of the Proposal from the link below:

https://drive.google.com/file/d/1zXQfwVAGNy930lk40dkpz-2ciiO5ERpN/view?usp=sharing

This Proposal has been reviewed and verified by the IEC according to Condition 3.1 of Environmental Permit No. EP-602/2021.

A copy of our response to comments on the Baseline Monitoring Report is also attached for your review.

Thank you.

#### F. C. Tsang

### **Environmental Team Leader**

T: +852 2698 8060 | F: +852 2698 9383

fc.tsang@aurecongroup.com

Unit E, 12/F, Ford Glory Plaza, Nos. 37-39 Wing Hong Street, Cheung Sha Wan, Kowloon, Hong Kong www.aurecongroup.com





DISCLAIMER

The information contained in this communication from the sender is confidential. It is intended solely for use by the recipient and others authorized to receive it. If you are not the recipient, you are hereby notified that any disclosure, copying, distribution or taking action in relation of the contents of this information is strictly prohibited and may be unlawful.

From: Leo Lam <are.leolam@21wsd21.com>
Sent: Thursday, March 30, 2023 10:43 AM

**To:** <a href="mailto:gemini.lam@chunwo.com">gemini.lam@chunwo.com</a>; <a href="mailto:ivanting@umwelt.consulting">ivanting@umwelt.consulting</a>; <a href="mailto:F.C.Tsang@aurecongroup.com">F.C.Tsang@aurecongroup.com</a>>

Cc: Wilson Lam <cre.wilsonlam@21wsd21.com>; Alan Kwong <sre.alankwong@21wsd21.com>; Kirk Lam

<sre.kirklam@21wsd21.com>; Howie Ho <re.howieho@21wsd21.com>; PAUL YU CHI KUEN

<paul.yu@chunwo.com>; KENNY POON CHIN YU <kenny.poon@chunwo.com>

Subject: FW: Contract No. 21/WSD/21 - Relocation of Diamond Hill Fresh Water and Salt Water Service

Reservoirs to Caverns (EP No. EP-602/2021) Submission of Baseline Monitoring Report

Dear all,

Further to your submission regarding Baseline Monitoring Report ref. CWSJV/1076/CSF/0051-2023 dated 17 March 2023, please find attached memo from EPD to WSD regarding comments on the captioned report for your advance information and revision.

Please note that the formal correspondence will be issued to you afterwards. Best Regards,

Leo Lam

## Leo M. T. Lam | ARE (G)(2)

**BINNIES HONG KONG LIMITED** | 21/WSD/21 – Relocation of Diamond Hill Fresh Water and Salt Water Reservoirs to Caverns

ODHSR2 Co-office – Unit No. 502, 5/F, Pioneer Place, 33 Hoi Yuen Road, Kwun Tong, Kowloon, Hong Kong +852 9706 8797 M | Email are.leolam@21wsd21.com



🛂 43/F AIA Kowloon Tower, 100 How Ming Street, Kwun Tong, Kowloon, Hong Kong

This message contains confidential information and is intended only for the individual named. If you are not the named addressee, you should not disseminate, distribute or copy this e-mail. Please notify the sender immediately by e-mail if you have received this e-mail by mistake and delete this e-mail from your system. E-mail transmission cannot be guaranteed to be secure or error-free as information could be intercepted, corrupted, lost, destroyed, arrive late or incomplete, or contain viruses. The sender therefore does not accept liability for any errors or omissions in the contents of this message, which arise as a result of e-mail transmission. If verification is required, please request a hard-copy version.

Before printing think about your responsibility and commitment to the ENVIRONMENT!

### **Disclaimer**

The information contained in this communication from the sender is confidential. It is intended solely for use by the recipient and others authorized to receive it. If you are not the recipient, you are hereby notified that any disclosure, copying, distribution or taking action in relation of the contents of this information is strictly prohibited and may be unlawful.

This email has been scanned for viruses and malware, and may have been automatically archived by Mimecast, a leader in email security and cyber resilience. Mimecast integrates email defenses with brand protection, security awareness training, web security, compliance and other essential capabilities. Mimecast helps protect large and small organizations from malicious activity, human error and technology failure; and to lead the movement toward building a more resilient world. To find out more, visit our website.[attachment "Memo\_21WSD21\_from EPD (BMP).pdf" deleted by PP HSU/EPD/HKSARG] [attachment "P221002-RML-V.pdf" deleted by PP HSU/EPD/HKSARG] [attachment "21WSD21 - EPD (RtoC)\_4Apr2023.pdf" deleted by PP HSU/EPD/HKSARG]

#### **Disclaimer**

The information contained in this communication from the sender is confidential. It is intended solely for use by the recipient and others authorized to receive it. If you are not the recipient, you are hereby notified that any disclosure, copying, distribution or taking action in relation of the contents of this information is strictly prohibited and may be unlawful.

This email has been scanned for viruses and malware, and may have been automatically archived by Mimecast, a leader in email security and cyber resilience. Mimecast integrates email defenses with brand protection, security awareness training, web security, compliance and other essential capabilities. Mimecast helps protect large and small organizations from malicious activity, human error and technology failure; and to lead the movement toward building a more resilient world. To find out more, visit our website.[attachment "P221002-RML-R3-V.pdf" deleted by PP HSU/EPD/HKSARG]





### Contract No. 21/WSD/21

Relocation of Diamond Hill Fresh Water and Salt Water Service Reservoirs to Caverns

**Proposal of Updating Air Quality and Noise Monitoring Stations** for Baseline and Impact Monitoring

Prepared for:

**Water Supplies Department** 

Prepared by:

**Acuity Sustainability Consulting Limited** 

Date: 2 May 2023

Project No.: ASCL-230168321

Reference No.: PAM-3.0

Certified by:

F. C. Tsang

**Environmental Team Leader** 





# Content

1.	INTRODUCTION					
1.1	Project Information					
1.2	Purpose of the Proposal					
2.	NOIS	E MONITORING	. 2			
2.1	Road I	Pavement at Lung Cheung Road next to Meridian Hill (NM-1a)	2			
2.2	Tsui Chuk Garden (NM-4)					
2.3	Additi	onal Noise Monitoring Locations	. 2			
3.	AIR QUALITY MONITORING5					
3.1	Tsui C	Chuk Garden (DM-4)	5			
List of	Figure	es				
Figure	2.1	Locations of Noise Monitoring Stations for Baseline Monitoring in Februar March 2023	y/			
Figure	2.2	Location Map of Trenchless Method and Open Trench Method				
Figure	2.3	Locations of Updated Noise Monittoring Stations				
Figure	3.1	Locations of Updated Air Quality Monitoring Stations				
List of	Annex	xes				
Annex	A	Responses of Property Management Offices/ Incorporated Owners to the ET Request of Air Quality/ Noise Monitoring within the Premises	's			
Annex	В	Representative Noise Sensitive Receivers during Construction Phase				
Annex	C	Locations of Construction Noise Monitoring Stations Proposed in the EM& Manual	A			
Annex	D	Locations of Air Quality Monitoring Stations Proposed in the EM&A Manual				
Annex E		Site Photos of Proposed Air Quality Monitoring Station at DM-4 and Proposed Noise Monitoring Stations at NM-4, NM-5, and NM-6				





### 1. INTRODUCTION

### 1.1 Project Information

- 1.1.1 The relocated Diamond Hill Fresh Water and Salt Water Service Reservoirs (DHSRs) will be constructed in a series of caverns linked by access tunnels and adits. The relocated Diamond Hill Fresh Water Service Reservoirs (DHFWSR) and Diamond Hill Salt Water Service Reservoirs (DHSWSR) will be compartmented while the existing Diamond Hill Pumping Station (DHPS) will be split into two (2) pump houses for fresh and salt water supply when relocated.
- 1.1.2 Ancillary facilities to be constructed near the tunnel portal may include transformer room, switch room, emergency generator room, control room, ventilation building, and pumping station control room, which will be constructed in an above-ground building outside the tunnel.
- 1.1.3 The scope of the Project comprises the following:
  - a) Construction of the relocated DHSRs and associated pumping stations and water main laying works;
  - b) Construction of tunnels, adits, ventilation system and caverns for accommodating the relocated DHSRs and the associated facilities;
  - c) Terminating the operation of the existing DHSRs and the associated facilities; and
  - d) All other associated works that are incidental to and necessary for the completion of the Project.

### 1.2 Purpose of the Proposal

- 1.2.1 Following the submission of the Baseline Monitoring Report (Ref. No. BMR-3.1, dated 17 March 2023) under Condition 3.3 of Environmental Permit (EP) No. EP-602/2021, comments were issued by the EPD regarding the suitability of noise monitoring at NM-1a, setting up air quality and noise monitoring station at Tsui Chuk Garden, and any additional noise monitoring stations for watermains construction works along Chuk Yuen Road, Sheung Fung Street and Shatin Pass Road.
- 1.2.2 This Proposal is prepared by the Environmental Team (ET) to respond to the EPD comments. It provides a review of the suitability of noise monitoring at NM-1a and any alternative monitoring location nearby. The resumption of air quality and noise monitoring at Tsui Chuk Garden, and provision of two additional noise monitoring stations at Shatin Pass Estate and Sheung Fung Street are also elaborated in this Proposal.





## 2. NOISE MONITORING

### 2.1 Road Pavement at Lung Cheung Road next to Meridian Hill (NM-1a)

- 2.1.1 Noise monitoring station (NM-1a) at the road pavement of Lung Cheung Road next to Meridian Hill (**Figure 2.1**) was proposed in the Baseline Monitoring Report (Ref. No. BMR-3.1, dated 17 March 2023) as an alternative noise monitoring station of NM-1 at Tower 1, Meridian Hill. The monitoring station was facing the site of the proposed ancillary building and tunnel portal next to Lion Rock Park Transit Nursery.
- 2.1.2 NM-1a was proposed as an alternative noise monitoring location as the Management Office (MO) of Meridian Hill had rejected the ET's request to set up and carry out noise monitoring within the premises (**Annex A**). An alternative noise monitoring station at the other noise sensitive receiver that has direct line of sight on the construction site similar to NM-1 was proposed at Block B, Peninsula Heights (NSR 1 in the approved EIA Report) (**Annex B**), which is about 70 m to the west of NM-1. However, the ET's proposal was also rejected by the MO of the Peninsula Heights (**Annex A**). As the other noise sensitive receivers (NSRs) near the site along Broadcast Drive was blocked or screened by the buildings at Peninsula Heights or Meridian Hill, they are not considered suitable for noise monitoring. Thus, the ET has reviewed and exhausted the possibility of setting up a noise monitoring station at all the potential NSRs near the construction site of the proposed ancillary building and tunnel portal before the ET proposed to relocate the station to NM-1a.
- 2.1.3 As reported in the Baseline Monitoring Report (Ref. No. BMR-3.1, dated 17 March 2023), high background noise levels were recorded at NM-1a during the baseline monitoring ( $L_{eq(30\text{-min})}$  ranges from 80.0 to 81.9 dB(A)) and exceeded the relevant Limit Level (75 dB(A)) for construction noise. Due to the dominance of road traffic noise at NM-1a, it is not considered appropriate to carry out noise monitoring at this station during the construction phase. As mentioned in **Section 2.1.2**, no other noise sensitive receivers near the site of proposed ancillary building are considered suitable for alternative noise monitoring. Thus, the monitoring station at NM-1a should be cancelled and no alternative is proposed.

### 2.2 Tsui Chuk Garden (NM-4)

2.2.1 Tower 6, Tsui Chuk Garden (NM-4) is one of the four proposed noise monitoring stations at the NSRs under the approved EM&A Manual (Annex C). It was not included in the baseline noise monitoring carried out in February and March 2023 as no response to the ET's request of noise monitoring was received from the MO or Incorporated Owners (IO) of Tsui Chuk Garden before the deadline. As the IO of Tsui Chuk Garden has eventually expressed no objection to environmental monitoring works at Tsui Chuk Garden (Annex A), it is now proposed to resume baseline and impact noise monitoring at Tower 6, Tsui Chuk Garden. The station will be located at the roof of Tower 6, Tsui Chuk Garden facing Chuk Yuen Road (Annex E).

### 2.3 Additional Noise Monitoring Locations

2.3.1 Since open trench method would be adopted in some of the watermains construction works areas along Chuk Yuen Road, Sheung Fung Street and Shatin Pass Road, the





EPD advised the ET to consider setting up one or two additional noise monitoring points along the aforementioned works area when there are construction works at the vicinity. With reference to the approved EIA Report, site visits were carried out on 29 March 2023 and 3 April 2023 at Chuk Yuen Road, Sheung Fung Street and Shatin Pass Road to identify suitable locations of noise monitoring where open trench construction works would be carried out near the identified NSRs (**Figure 2.2**). Having considered the road traffic conditions at Chuk Yuen Road, Sheung Fung Street and Shatin Pass Road, and the space available for the noise monitoring, two NSRs were selected for noise monitoring, namely:

- NSR 25, Wo Tin House, Shatin Pass Estate; and
- NSR P1, Sheung Fung Street Customs Staff Quarter.
- 2.3.2 The noise monitoring locations will be located at the road pavements just outside the premises of the two NSRs. These additional monitoring stations will meet the following criteria of alternative monitoring location as stated in Section 5.4.3 of the EM&A Manual.
  - i. Monitoring at sensitive receivers close to the major site activities that are likely to have noise impacts;
  - ii. Monitoring should close to or at the NSRs as defined in the EIAO-TM; and
  - iii. Assurance of minimal disturbance to the occupants during monitoring.
- 2.3.3 In addition, NSR 25 and NSR P1 would be relatively less affected by the road traffic noise than the other NSRs where open trench construction works would be carried out.
- 2.3.4 The locations of updated baseline and impact noise monitoring are listed in **Table 2.1** and **Figure 2.3.**

**Table 2.1 Updated Baseline and Impact Noise Monitoring Stations** 

ID	NSR ID	Description	Type of Noise Measurement
NM-2	NSR 3	Chun Sing House, Tin Ma Court	Façade
NM-3	NSR 5	Grace Methodist Church Kindergarten Façade	
NM-4	NSR 7	Block 6, Tsui Chuk Garden	Façade
NM-4a	NSR 6	Wang King House, Tin Wang Court Free-field	
NM-5	NSR 25	Wo Tin House, Shatin Pass Estate Façade	
NM-6	NSR P1	P1 Sheung Fung Street Customs Staff Quarter Free-field	

2.3.5 **Annex E** shows the site photos of the proposed noise monitoring locations at NM-4, NM-5, and NM-6.

Contract No. 21/WSD/21 Relocation of Diamond Hill Fresh Water and Salt Water Service Reservoirs to Caverns Proposal of Updating Air Quality and Noise Monitoring Stations





2.3.6 Once the proposed locations at NM-4, NM-5 and NM-6 are approved, baseline noise monitoring will be carried out at these locations according to the procedure agreed in the Baseline Monitoring Methodology (Ref. No. BMM-2.0, dated 13 February 2023).





#### **3.** AIR QUALITY MONITORING

#### 3.1 Tsui Chuk Garden (DM-4)

- 3.1.1 Tower 6, Tsui Chuk Garden (DM-4) is one of the four proposed air quality monitoring stations at the identified air sensitive receivers under the approved EM&A Manual (Annex D). It was not included in the baseline air quality monitoring carried out in February and March 2023 as no response to the ET's request of air quality monitoring was received from the MO or IO of Tsui Chuk Garden before the deadline. As the IO of Tsui Chuk Garden has eventually expressed no objection to environmental monitoring works at Tsui Chuk Garden, it is now proposed to resume baseline and impact air quality monitoring at Tower 6, Tsui Chuk Garden. The station will be located at the roof of Tower 6, Tsui Chuk Garden facing Chuk Yuen Road (Annex E).
- 3.1.2 The locations of updated baseline and impact air quality monitoring stations are listed in Table 3.1 and Figure 3.1.

**Table 3.1 Updated Baseline and Impact Air Quality Monitoring Stations** 

ID	ASR ID	Description
DM-1	ASR 2	Tennis Court near Tin Ma Court
DM-2	ASR 5	Chun Sing House, Tin Ma Court
DM-3	ASR 7	Grace Methodist Church Kindergarten
DM-4	ASR 9	Block 6, Tsui Chuk Garden
DM-4a	ASR 8	Wang King House, Tin Wang Court

3.1.3 Once the proposed resumption of air quality monitoring at DM-4 is approved, baseline air quality monitoring will be carried out at DM-4 according to the procedure agreed in the Baseline Monitoring Methodology (Ref. No. BMM-2.0, dated 13 February 2023).

Contract No. 21/WSD/21 Relocation of Diamond Hill Fresh Water and Salt Water Service Reservoirs to Caverns Proposal of Updating Air Quality and Noise Monitoring Stations





# **Figures**

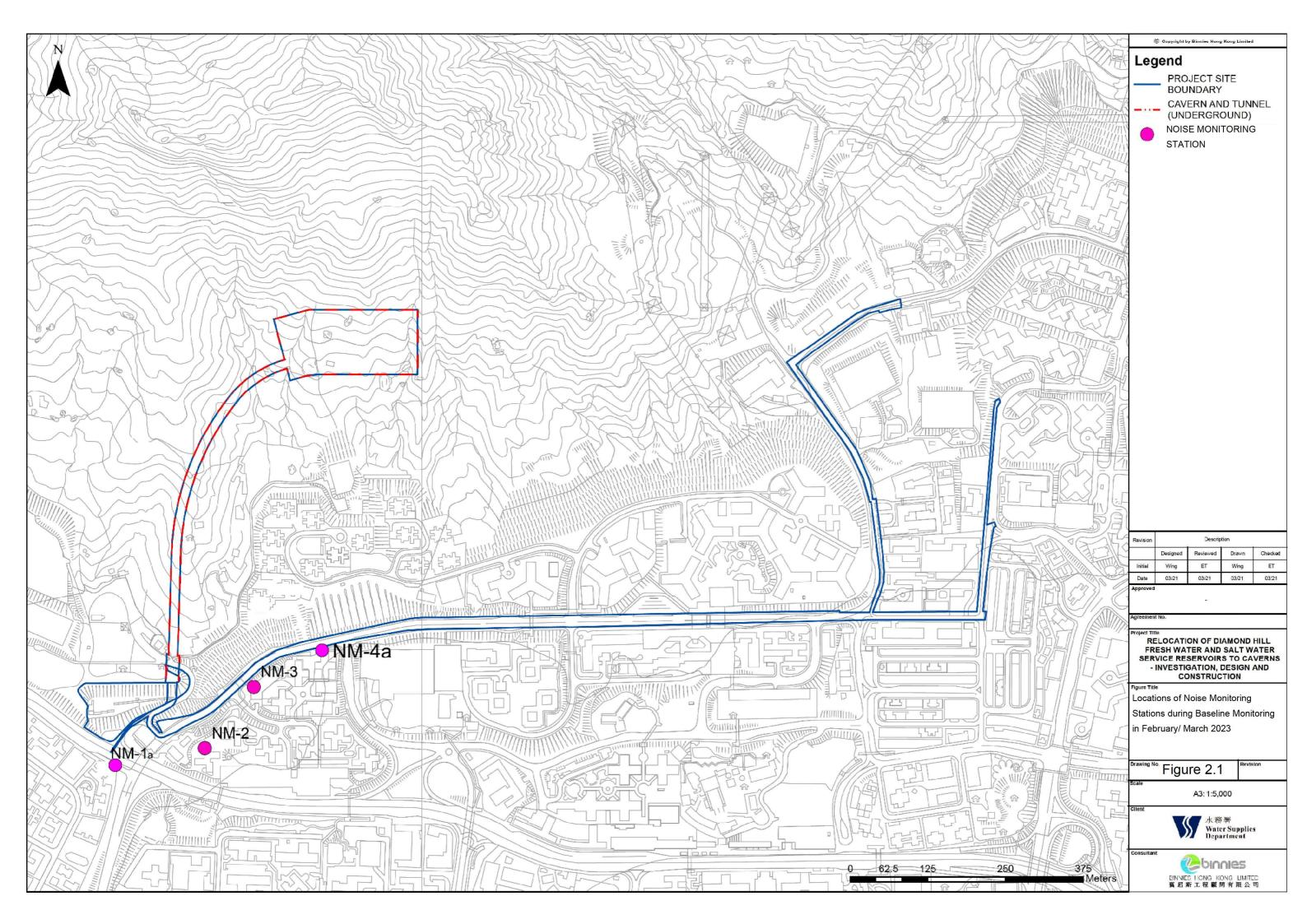
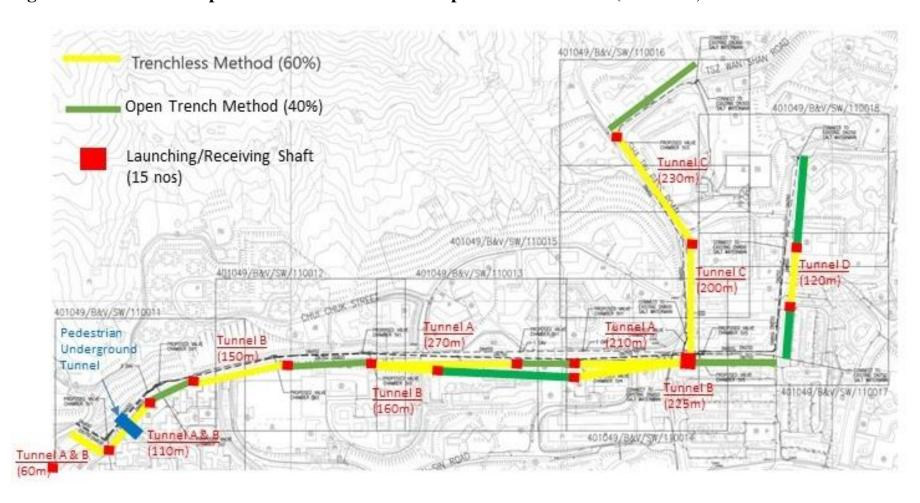
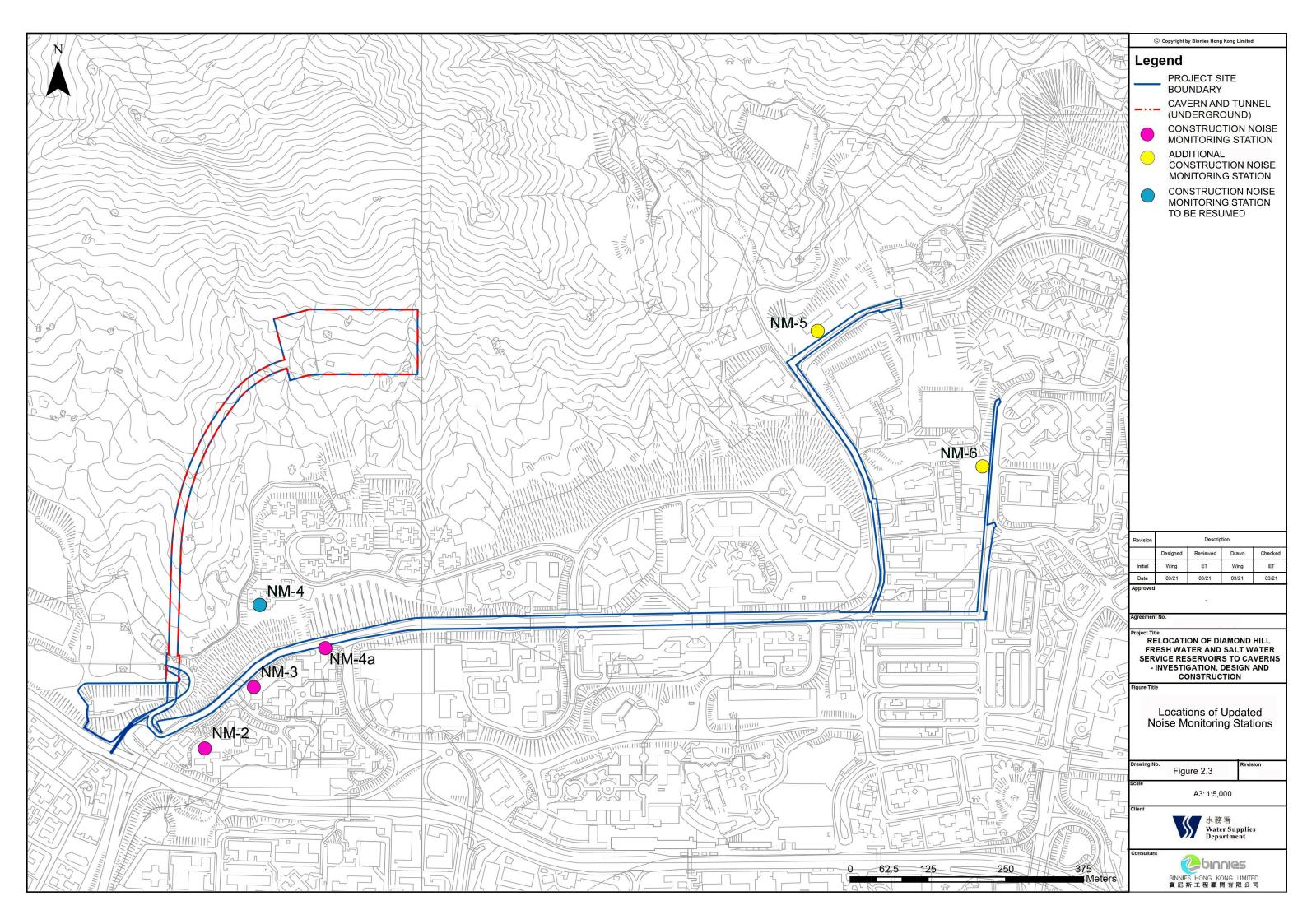


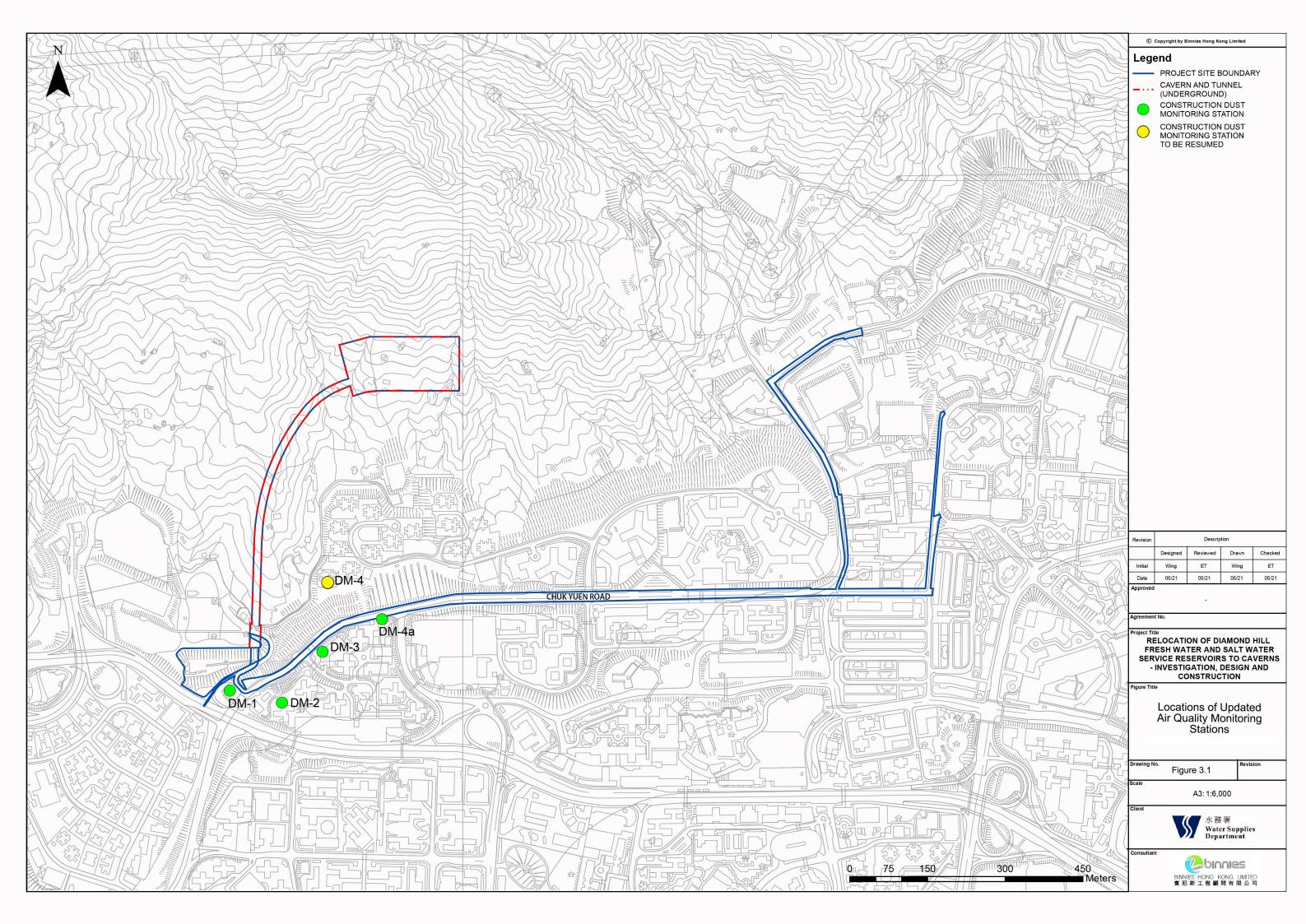




Figure 2.2 Location Map of Trenchless Method and Open Trench Method (Tentative)











## Annex A

Responses of Property Management Offices/ Incorporated Owners to the ET's Request of Air Quality/ Noise Monitoring within the Premises





致尚御物業管理處:

合約編號:21/WSD/21-搬遷鑽石山食水及海水配水庫往岩洞

#### 基線噪音監測-地方之提供



為監察工程對周邊噪音的影響,俊和-中國水電聯營委聘凱淇環境顧問有限公司進行基 線噪音監察(見附件一)。根據本工程已批核之環境影響評估報告及環境監察及審核 手冊, 貴屋苑被選擇為合適的監察站,故欲於 貴屋苑指定位置進行噪音監察。有關 詳情如下:

- 環境監測儀器:聲級計一部(見附件二),所有儀器會於每次監測完成後取回
- 場地:尚御1座
- 安裝:儀器會被放置在三腳架上
- 電源: 毌需提供
- 環境監測日期:預計 2023 年 2 月(其中十四天)
- 時間:09:00-18:00(其中三十分鐘)

是次監測工作對整項工程及鑽石山一帶之社區環境有重大幫助,誠希 貴屋苑能提供安 置場地。為使工程得以順利進行,煩請 貴苑於 2023 年 2 月 6 日之前作出回應。敬希 回覆!

如有任何查詢,歡迎隨時與我司曾先生(電話:26986833)聯絡。

台安

Tour Fauldery

凱淇環境顧問有限公司 環境小組代表 曾繁昌謹上

二零二三年一月三十一日

#### 附件

一:俊和-中國水電聯營環境小組聘任書

二:聲級計介紹(共1頁)

Nos. 37-39 Wing Hong Street, Kowloon, Hong Kong | http www.acuityhk.com | www.aurecongroup.com

#### 回條

水務署合約編號-21/WSD/21 搬遷鑽石山食水及海水配水庫往岩洞 基線噪音監測 - 地方之提供

致:曾先生

傳真(2698 9383)

場地。

本方收到有關上述工程通知,並同意 / 不同意 \* 為工程的環境監察工作於上址提供監測



### 負責人(簽名及蓋印)

姓名: Gary Chung

電話: 2189 2888

日期: -1 FEB 2023

•請刪除不適用者

附件一:俊和-中國水電聯營環境小組聘任書



Your reference:

Our reference: CWSJV/1076/0070-2023

31 January 2023

Acuity Sustainability Consulting Limited Flat/RM E, 12/F, Ford Glory Plaza, Nos. 37-39 Wing Hong Street, Kowloon, Hong Kong

Dear Sir / Madam,

Contract No. 21/WSD/21
Relocation of Diamond Hill Fresh Water and Salt Water Service Reservoirs to Caverns

## Appointment of Environmental Team for Contract No. 21/WSD/21 Relocation of Diamond Hill Fresh Water and Salt Water Service Reservoirs to Caverns

Acuity Sustainability Consulting Limited (Acuity) is appointed as the environmental team for Contract No. 21/WSD/21 Relocation of Diamond Hill Fresh Water and Salt Water Service Reservoirs to Caverns. This is to authorize Acuity, on behalf of Chun Wo – Sinohydro JV to conduct relevant Air and Noise Monitoring for the captioned project. We also authorize Acuity to obtain the required information or approval from various government departments / public utilities companies / private premises.

Should you have any further queries, please feel free to contact Miss Gemini Lam of Chun Wo - Sinohydro JV at 6334 6505.

Yours faithfully, For and on behalf of


CHUN WO - SINOHYDRO JV

Kenny Poon Site Agent PY/KP/gl

> 香港九龍長沙灣大南西街 601 至 603 號香港鈔散工集大與一期五集 C 座 5C, Hong Kong Spinners Industrial Building Phase 1, 601-603 Tai Nan West Street, Cheung Sha Wan, Kowloon, Hong Kong Tel: (852) 3758 8711 Fax: (852) 2744 6937

Our ref.: CWSJV/1076/0070-2023

附件二: 聲級計照片 Photos of instrument:







致星輝豪庭物業管理處:

合約編號: 21/WSD/21 - 搬遷鑽石山食水及海水配水庫往岩洞

基線噪音監測-地方之提供

為監察工程對周邊噪音的影響,俊和-中國水電聯營委聘凱淇環境顧問有限公司進行基線噪音監察(見附件一)。根據本工程已批核之環境影響評估報告及環境監察及審核手冊, 貴屋苑被選擇為合適的監察站,故欲於 貴屋苑指定位置進行噪音監察。有關詳情如下:

● 環境監測儀器:聲級計一部(見附件二),所有儀器會於每次監測完成後取回

• 場地:星輝豪庭 B 座天台

• 安裝:儀器會被放置在三腳架上

• 電源: 毋需提供

• 環境監測日期:預計2023年2月(其中十四天)

• 時間: 09:00 - 18:00 (其中三十分鐘)

是次監測工作對整項工程及鑽石山一帶之社區環境有重大幫助,誠希 貴屋苑能提供安置場地。為使工程得以順利進行,煩請 貴苑於 2023 年 2 月 6 日之前作出回應。敬希回覆!

如有任何查詢,歡迎隨時與我司曾先生(電話:26986833)聯絡。

台安

凱淇環境顧問有限公司 環境小組代表 曾繁昌謹上

Tour Faibleng

二零二三年二月二日

#### 附件

一:俊和-中國水電聯營環境小組聘任書

二:聲級計介紹(共1頁)

2023/02/02 16:24 PENI

From: Aculty Sustainability

(FAX)21873898

P.001/001

RX Date/Time

2023/02/02

15:54

P.002

02/02/2023 15:48

#298 P.002/004

回條

水務署合約編號 - 21/WSD/21 搬遷鑽石山食水及海水配水庫往岩洞 基線噪音監測 - 地方之提供

致: 曾先生

傅真(2698 9383)

本方收到有關上述工程通知,並<del>同意</del> / 不同意\*為工程的環境監察工作於上址提供監測場地。



負責人(簽名及蓋印)

姓名: H.T. Williams APO/PENI

電話: 2187 3808

日期: 02 FE8 2023

·請刪除不適用者

附件一:俊和-中國水電聯營環境小組聘任書



Your reference:

Our reference: CWSJV/1076/0070-2023

31 January 2023

Acuity Sustainability Consulting Limited Flat/RM E, 12/F, Ford Glory Plaza, Nos. 37-39 Wing Hong Street, Kowloon, Hong Kong

Dear Sir / Madam.

Contract No. 21/WSD/21
Relocation of Diamond Hill Fresh Water and Salt Water Service Reservoirs to Caverns

# Appointment of Environmental Team for Contract No. 21/WSD/21 Relocation of Diamond Hill Fresh Water and Salt Water Service Reservoirs to Caverns

Acuity Sustainability Consulting Limited (Acuity) is appointed as the environmental team for Contract No. 21/WSD/21 Relocation of Diamond Hill Fresh Water and Salt Water Service Reservoirs to Caverns. This is to authorize Acuity, on behalf of Chun Wo – Sinohydro JV to conduct relevant Air and Noise Monitoring for the captioned project. We also authorize Acuity to obtain the required information or approval from various government departments / public utilities companies / private premises.

Should you have any further queries, please feel free to contact Miss Gemini Lam of Chun Wo – Sinohydro JV at 6334 6505.

Yours faithfully, For and on behalf of

CHUN WO - SINOHYDRO JV

Kenny Poon Site Agent PY/KP/gl


香港九龍長沙灣大潮西街 601 至 603 號香港紗殿工業大廈一期五樓 C 座

5C, Hong Kong Spinners Industrial Building Phase 1, 601-603 Tai Nan West Street, Cheung Sha Wan, Kowloon, Hong Kong

Tel: (852) 3758 8711 Fax: (852) 2744 6937

Our ref.: CWSJV/1076/0070-2023

附件二: 聲級計照片 Photos of instrument:







致翠竹花園物業管理處:

合約編號: 21/WSD/21 - 搬遷鑽石山食水及海水配水庫往岩洞

基線之粉塵及噪音監測-地方之提供

為監察工程對周邊空氣質素及噪音的影響,俊和-中國水電聯營委聘凱淇環境顧問有限 公司進行基線粉塵及噪音監察(見附件一)。根據本工程已批核之環境影響評估報告 及環境監察及審核手冊, 貴屋苑被選擇為合適的監察站,故欲於 貴屋苑指定位置進 行粉塵及噪音監察。有關詳情如下:

● 環境監測儀器:空氣懸浮粒子監測儀一部及聲級計一部(見附件二),所有儀器會 於每次監測完成後取回

• 場地: 翠竹花園第六座

• 安裝:儀器會被放置在三腳架上

• 電源: 毌需提供

環境監測日期:預計 2023 年 2 月(其中十四天)

• 時間:09:00-18:00(其中三小時)

是次監測工作對整項工程及翠竹花園一帶之社區環境有重大幫助,誠希 貴屋苑能提供 安置場地。為使工程得以順利進行,煩請 貴苑於 2023 年 2 月 6 日之前作出回應。敬 希回覆!

如有任何查詢,歡迎隨時與我司曾先生(電話:26986833)聯絡。

台安

Tour Faithery

凱淇環境顧問有限公司 環境小組代表 曾繁昌謹上

二零二三年二月二日

#### 附件

一:俊和-中國水電聯營環境小組聘任書

二:空氣懸浮粒子監測儀一部及聲級計介紹(共1頁)

Nos. 37-39 Wing Hong Street, Kowloon, Hong Kong | http www.acuityhk.com | www.aurecongroup.com

#### 回條

水務署合約編號 - 21/WSD/21

搬遷饋石山食水及海水配水摩往岩涧

基線之粉塵及噪音監測 - 地方之提供

致:先生/女士

傳真(2698 9383)

本方收到有關上述工程通知,並同意 / <del>不同意\*</del>為工程的環境監察工作於上址提供監測

場地。

· J &

負責人(簽名及蓋印)

姓名: Chan Even Man ( Chairlady of ID of Tsui Christ Grands)

電話: >35030

日期: YY Fala XOX3

·請酬除不適用者

附件一:俊和-中國水電聯營環境小組聘任書



Your reference:

Our reference: CWSJV/1076/0070-2023

31 January 2023

Acuity Sustainability Consulting Limited Flat/RM E, 12/F, Ford Glory Plaza, Nos. 37-39 Wing Hong Street, Kowloon, Hong Kong

Dear Sir / Madam,

Contract No. 21/WSD/21
Relocation of Diamond Hill Fresh Water and Salt Water Service Reservoirs to Caverns

# Appointment of Environmental Team for Contract No. 21/WSD/21 Relocation of Diamond Hill Fresh Water and Salt Water Service Reservoirs to Caverns

Acuity Sustainability Consulting Limited (Acuity) is appointed as the environmental team for Contract No. 21/WSD/21 Relocation of Diamond Hill Fresh Water and Salt Water Service Reservoirs to Caverns. This is to authorize Acuity, on behalf of Chun Wo – Sinohydro JV to conduct relevant Air and Noise Monitoring for the captioned project. We also authorize Acuity to obtain the required information or approval from various government departments / public utilities companies / private premises.

Should you have any further queries, please feel free to contact Miss Gemini Lam of Chun Wo – Sinohydro JV at 6334 6505.

Yours faithfully, For and on behalf of

CHUN WO - SINOHYDRO JV

Kenny Poon Site Agent PY/KP/gl

> 香港九龍長沙灣大席西街 601 至 603 號香港鈔駁工業大廈一期五樓 C 座 50, Hong Kong Spinners Industrial Building Phase 1,

601-603 Tai Nan West Street, Cheung Sha Wan, Kowloon, Hong Kong Tel: (852) 3758 8711 Fax: (852) 2744 6937

Our ref.: CWSJV/1076/0070-2023

## 附件二:

## 儀器照片 Photos of instrument:

空氣懸浮粒 子監測儀



聲級計



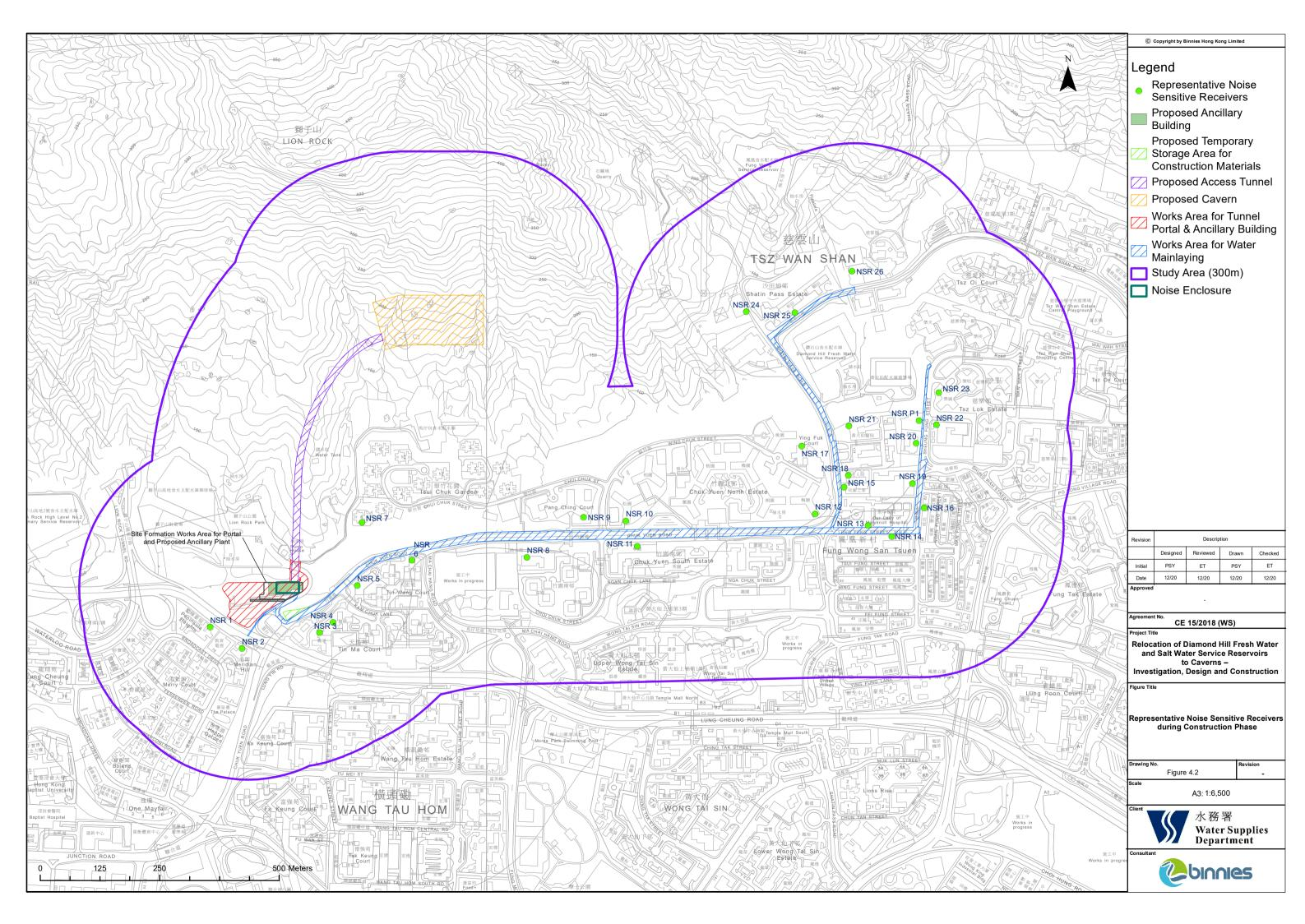


### Annex B

# **Representative Noise Sensitive Receivers during Construction Phase**

(Source: Relocation of Diamond Hill Fresh Water and Salt Water Service Reservoirs to Caverns,

Environmental Impact Assessment Report (EIAO Register No. AEIAR-232/2021).)



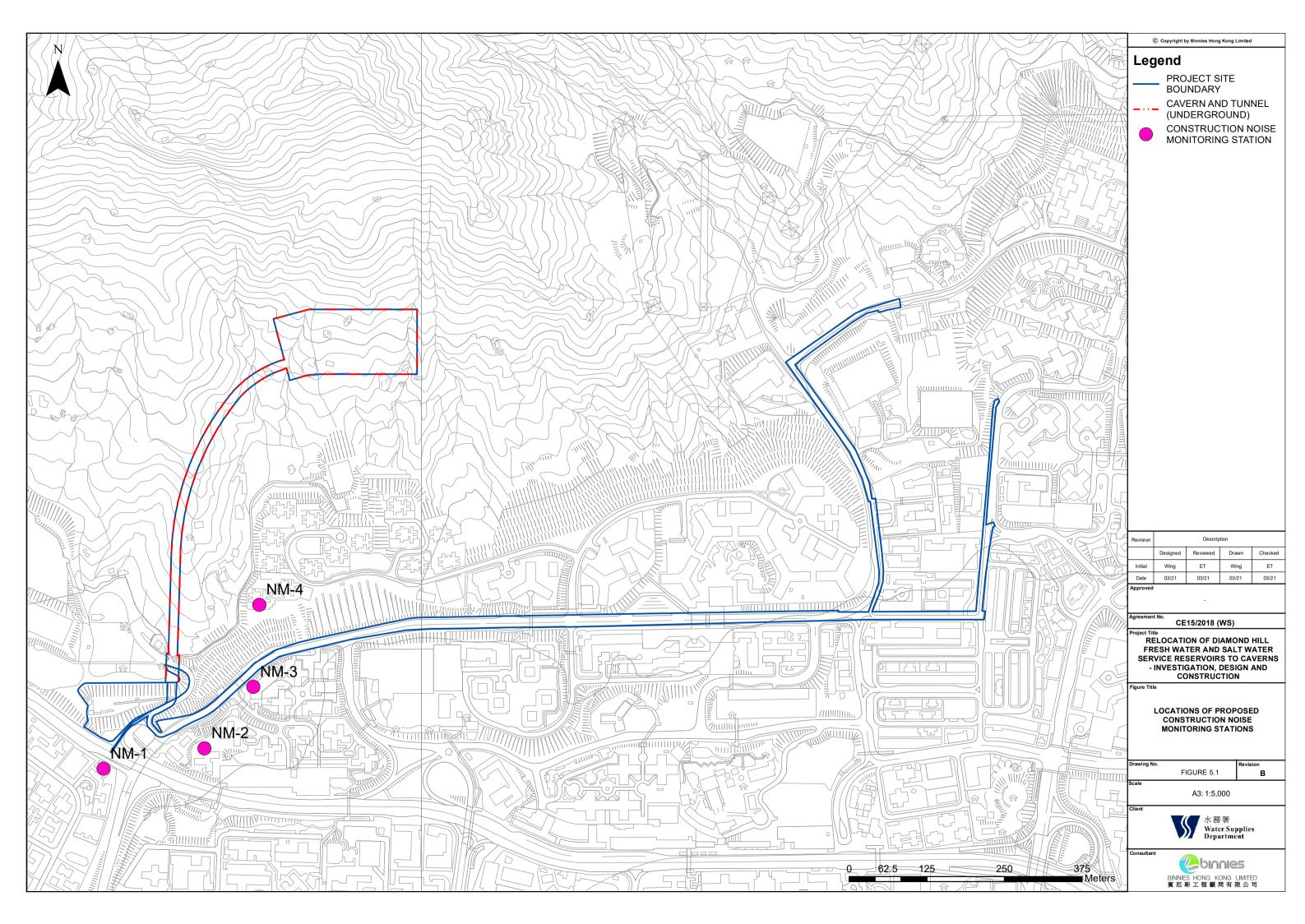


## Annex C

# **Locations of Construction Noise Monitoring Stations Proposed in the EM&A Manual**

(Source: Relocation of Diamond Hill Fresh Water and Salt Water Service Reservoirs to Caverns,

Environmental Monitoring and Audit Report (EIAO Register No. AEIAR-232/2021).)





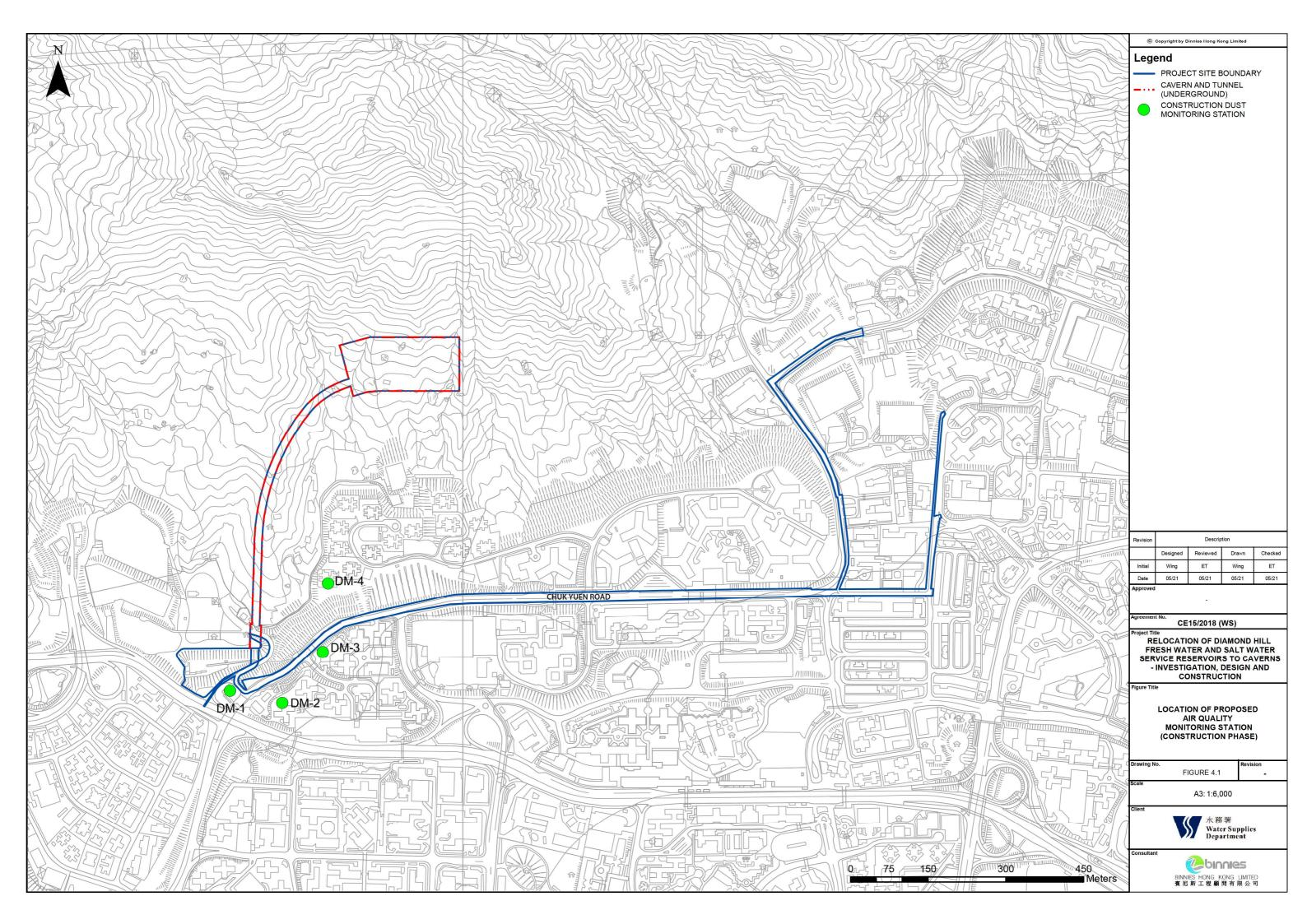


### **Annex D**

# **Locations of Air Quality Monitoring Stations Proposed in the EM&A Manual**

(Source: Relocation of Diamond Hill Fresh Water and Salt Water Service Reservoirs to Caverns,

Environmental Monitoring and Audit Report (EIAO Register No. AEIAR-232/2021).)







### **Annex E**

Site Photos of Proposed Air Quality Monitoring Station at DM-4 and Proposed Noise Monitoring Stations at NM-4, **NM-5, and NM-6** 





#### **Proposed Air Quality Monitoring Station at DM-4**



Remark: The direction facing the project site is indicated by red arrow on each photo.





#### Proposed Noise Monitoring Stations at NM-4, NM-5, and NM-6.



NM-4 Block 6, Tsui Chuk Garden (roof)



NM-5 Wo Tin House, Shatin Pass Estate (road pavement outside the building)



NM-6 Sheung Fung Street Customs Staff Quarters (road pavement outside the premises)

Remark: The direction facing the project site is indicated by red arrow on each photo.